Planning Proposal to amend Newcastle LEP 2012



Heritage Amendments

CONTENTS

Summary of Proposal	i
Background	i
Site	i
Part 1 - Objectives or Intended Outcomes	1
Part 2 - Explanation of Provisions	1
Part 3 – Justification	8
Section A - Need for the planning proposal	8
Section B - Relationship to strategic planning framework	8
Section C - Environmental, social, and economic impact	14
Section D - State and Commonwealth interests	14
Part 4 – Mapping	15
Part 5 – Community Consultation	16
Part 6 – Project Timeline	17
Appendix A - Interiors Notation	
Appendix B - Removal of Items from Part 1 of the Heritage Schedule	
Appendix C - Amendment to Part 1 Item Listings	
Appendix D - Additional Part 1 Heritage Items	
Appendix E - Archaeological sites	

HERITAGE AMENDMENTS

Summary of Proposal

This planning proposal aims to correct various anomalies within Schedule 5 Environmental Heritage and the Heritage Maps of Newcastle Local Environmental Plan (LEP) 2012.

Background

The Newcastle LEP 2012, gazetted in June 2012, lists over 700 heritage items and six heritage conservation areas under Schedule 5, Environmental Heritage.

Since gazettal of the LEP, anomalies relating to item descriptions and names in the schedule have become apparent. A number of items in the schedule also need to be amended to be made consistent with new listings on the State Heritage Register (SHR) or require removal due to the heritage significance being compromised or lost due to unsympathetic alterations and additions to the buildings.

A number of new items and archaeological sites are also recommended to be included in the LEP to ensure the instrument accurately reflects the current heritage in Newcastle.

Site

This planning proposal applies to multiple parcels of land, which are identified in 'Part 2-Explanation of Provisions' and attached to this planning proposal. 'Part 4 – Mapping' of this planning proposal indicates which LEP maps will be required to be amended.

Part 1 - Objectives or Intended Outcomes

The intent of the planning proposal is to correct several anomalies and update the Heritage Maps and Schedule 5 Environmental Heritage of Newcastle LEP 2012 to reflect the current heritage in Newcastle. The schedule will be updated so that certain items will be made consistent with the SHR or removed if they no longer hold heritage significance. In addition, the planning proposal recommends a small number of items and archaeological sites be considered for inclusion in the schedule to the LEP.

Part 2 - Explanation of Provisions

The proposal includes an amendment to Schedule 5 Environmental Heritage of Newcastle LEP 2012.

There are five different components to this Planning Proposal:

- Inclusion of "interiors notation" for all relevant heritage items, including proposed and recently gazetted items
- Removal of two items from Part 1 of Schedule 5
- Amendment to a number of existing Part 1 Heritage listings:
 - Change in the level of significance of items
 - o Amendment to various item names or descriptions to better reflect the item
- Six items are proposed to be included as new Part 1 Heritage Items
- Four items are proposed to be added as "Part 3 Archaeological Sites" in Schedule 5 of the Newcastle LEP 2012.

1. Including Interiors Notation (see Appendix A)

Clause 5.10(2)(b) of NLEP 2012 states that Development Consent is required for "altering a heritage item that is a building by making structural changes to its interior or by making changes to anything inside the item that is specified in Schedule 5 in relation to the item".

This wording was the outcome of an amendment to the Standard Instrument Order in 2010 which included a new provision, requiring that non-structural changes to the interior of a heritage item no longer require consent. Council has since encountered problems with this new provision. Owners of heritage items have been able to remove significant interiors without consent where they are non-structural.

This planning proposal requests that Schedule 5 be amended to include the words "including interiors" after those selected heritage items where it is possible that interiors may be significant. This will ensure the "interiors" are captured by the wording of 5.10(2)(b) or by making changes to anything inside the item that is specified in Schedule 5.

A list of items affected by this amendment are attached to this planning proposal (**Appendix A**). Marrickville Council has recently had amendments gazetted to this effect.

The interiors notation is to be applied to any new buildings gazetted as part of Amendment No. 13 to Newcastle LEP 2012.

2. Removal of Items from Part 1 of the Heritage Schedule (see Appendix B)

The following two (2) items are proposed to be removed from the Heritage Schedule:

Ref	Item Name	Map Sheet	Justification
Item 189	Islington RSL Memorial Hall 113 Albert Street, Islington	Remove item from Map Sheet HER_004FA	The building has been compromised due to a number of alterations and no longer has any heritage significance.
Item 300	Stallards Garage 152 Glebe Road, Merewether	Remove item from Map Sheet HER_004G	The building has been compromised beyond recognition from its original LEP listing in 2003 and no longer has any heritage significance. The item will remain in the Heritage Conservation Area.

3. Amendment to Part 1 Item listings (see Appendix C for those items below requiring amended maps)

The following ten (10) existing Part 1 Heritage items require amendments:

Item No	Item Name	Proposed Changes	Justification
Item 88	Former signalman's cottage	Change "level of significance" from local to "State nominated".	Item has been endorsed by NSW Heritage Council as state significant but not on SHR.
Item 201	Former Regent Picture Theatre	Change "level of significance" from local to "State nominated".	Item has been endorsed by NSW Heritage Council as state significant but not on SHR.
Item 279	Former Salvation Army Citadel	Change "Item name" to be "Former Salvation Army Citadel and residence at 29 Dora Street". Also include 29 Dora Street to property description.	29 Dora Street is mapped correctly. The item name and address should be amended to correct anomaly and reflect heritage listing.
Item 371	Former Newcastle East Public School	Change "level of significance" from local to "State".	Item listed on the SHR on 2 April 1999.
Item 418	Civic Theatre	Change "level of significance" from local to "State". Delete the word nominated.	Item added to the SHR - SHR No. 1883 - GG 27 September 2012 – Newcastle City Hall and Civic Theatre Precinct.

Item No	Item Name	Proposed Changes	Justification
Item 460	Shepherds Hill Defence Group Military Installations, including residence, observation post and gun placement	 Change property description to Lot 3116 DP 755247, Lot 42 DP 152846, Lot 78 DP 154075 and SP 4203. Amend "Item name" to read "Shepherds Hill Defence Group Military Installations" to be consistent with the SHR. The residence, observation post and gun emplacement are still included in this listing. 	Incorrect property description. Make consistent with SHR.
Item 473 and 474	"Former Military Hospital" and "Former Barracks"	 The entire James Fletcher Hospital site including Fletcher monument has been added to the SHR as "Newcastle Government House and Domain". This planning proposal aims to combine the items to make consistent with the boundary and description in the SHR and amend "Item name" to read "Newcastle Government House and Domain" for consistency. This will include an update to the property description to include Lot 10 DP 1087691, Lot 7059 DP 1116454 and Lots 1 & 2 DP 1199904 and amendment to map sheet HER_004K. 	Combine the items together and make the boundary consistent with the SHR boundary. Rename item to "Newcastle Government House and Domain".
Item 475	Fletcher Monument	This item also forms part of the "Newcastle Government House and Domain" listing in the SHR. It is included in the description and property boundary, so there is no need to list it individually. It is also currently reflected in the LEP as "local" which will be changed to "state" when combined with Items 473 and 474 above.	Combine the items together and make the boundary consistent with the SHR boundary. Rename item to "Newcastle Government House and Domain".
Item 480	Fort Scratchely group (buildings and underground forts - Coal River Precinct)	Amend "Item name" from "Fort Scratchely" to "Fort Scratchley".	Typo identified by Council officers.
Item 688	Stella Maris Seamans Mission	 Change property description from Lot A DP386601 (102 Hannell Street, Wickham) to Lot 1 DP 552322 (96 Hannell Street, Wickham). Amend map sheet HER_004FA to be consistent with listing. 	Incorrect property description.

4. Additional Part 1 Heritage Items (see Appendix D)

The following six (6) items are proposed to be included as new Part 1 Heritage Items:

Item No.	Suburb	Item Name	Address	Property Description	Significance	Map Sheet
New Item 1	New Lambton	Residence (dwelling at rear of property only), including interiors	33 Westcourt Rd	Lot 1, DP 12170	Local	HER_002F
New Item 2	New Lambton	Residence (dwelling at rear of property only), including interiors	39 Westcourt Rd	Lot B, DP 377409	Local	HER_002F
New Item 3	New Lambton	Brick Stormwater Culvert off Tyrone Street	41 Wallarah Rd	Part Lot 2, DP 219868	Local	HER_002F
New Item 4	Newcastle East	Wynn Court (Residence) , including interiors	25 Parnell Pl	Lot 7, DP 4296	Local	HER_004K
New Item 5	Stockton	Gladstone Hotel, including interiors	36 Mitchell St	Lot 1, DP 82958	Local	HER_004J
New Item 6	Stockton	Stockton Cemetery	344 Fullerton St	Lot 7032, DP 1053003	Local	HER_004J

Justification

Item 1 and 2 - New Lambton - Residences

These Residences have been identified in the New Lambton Heritage Study Review by Heritas Architecture, in 2011 for inclusion in the Newcastle LEP. The purpose of the Study was to determine the heritage significance and potential listing of a number of items in the LEP.

Both residences front Regent Lane rather than Westcourt Road. They were constructed before 1889 and originally sited within the Newcastle Pasturage Reserve lands. The significance of these items lie primarily in their unique form and siting on the allotment plus links to the earliest settlement in New Lambton. **Item 1** is also linked to a well-known and respected family known as the Gray family, several members were active in New Lambton Politics.

Item 3 - New Lambton - Brick Stormwater Culvert

The New Lambton Heritage Study Review recommends that this Brick Stormwater Culvert be included in the Newcastle LEP. Its ability to demonstrate the earliest infrastructure of both New Lambton and Newcastle is considered rare. It is believed that the culvert was likely to have been constructed in the late 19th century and therefore provides evidence of early culvert construction techniques and the provision of municipal services and development. Its construction is also linked to the Lambton Colliery and the rail line from their workings in

Durham Road. The material and intactness of the original fabric of the culvert renders the structure aesthetically distinctive. This early piece of infrastructure holds research value due to its original remaining fabric and its historical value.

Item 4 - Newcastle East - Wynn Court (Residence)

Wynn Court is representative of a two-storey terrace house built in the Inter-War period. It has associations with the Wynne family, who used to own the Victoria Theatre on Perkins Street. The house is virtually intact including its significant interior.

Item 5 - Stockton - Gladstone Hotel

The Gladstone Hotel is an example of an Inter-War period hotel designed in 1937 by the firm "Pitt and Merewether". The hotel demonstrates hotel design and construction during the period in Newcastle. The building, designed with Deco and Romanesque features, is an excellent example of their work and the external composition displays the essential features of these styles.

The Gladstone Hotel, formerly known as the Former Lookout Hotel, was identified in the Stockton Community Based Heritage Study (2009), as being historically significant and should be considered for inclusion in the Newcastle LEP.

Item 6 - Stockton - Stockton Cemetery

The cemetery was dedicated in June 1887. At 2007, it included 2012 inscriptions. It is still in use. The grave of Australia's first female Lord Mayor Joy Cummings is located here along with other notable people. The cemetery also holds potential for future research.

The Stockton Cemetery was identified in the Stockton Community Based Heritage Study (2009), as being historically significant and should be considered for inclusion in the NLEP.

5. Archaeological Sites (see Appendix E)

The following four items are proposed to be included as additional "Schedule 5 - Part 3 - Archaeological sites":

Suburb	Item name	Address	Property description	Signifi cance	Justification
Adamstown	Under- ground Well	Adjacent to house 87 Teralba Road, Adamstown (intersection of Bala & Teralba)	Well is located in Council's roadway, 500mm beneath the road surface under the gutter.	Local	 The well was discovered by Council road workers in 2007. The Bala Street well is of local archaeological significance as an example of a brick lined well to collect and store potable water on site, built during the mid-19th century. It is likely to have been erected before the subdivision of Adamstown as it is obvious from the 1896 plan which shows the cottage out of alignment with the street grid of 1896. It is locally significant for its association with early settlement of Adamstown. The well is also a remnant of the area prior to the layout of roads as well as predates the construction of both Bala Street and Teralba Road. Update Heritage Map Sheet HER_004C to reflect new additional item.
Wallsend	Old Wallsend Cemetery Park	25 Newcastle Road		Local	 The former Wallsend cemetery is historically and archaeologically significant at the local level as the place of burial of inhabitants of the Wallsend and Plattsburg areas during the 19th century. It is significant in the course of the history of the western coal mining districts of the greater Newcastle area as the primary place of internment of people between1863 and 1896. It is of research potential at the local level as it is an undisturbed landscape under the ground, with the headstones having been removed to the "New Wallsend Cemetery" on Sandgate Road. The cemetery fell into decline in the early 20th century and was acquired by Newcastle City Council in the 1960s and transformed into a 'rest park.' Update Heritage Map Sheet HER_002C to reflect new additional item.

Suburb	Item name	Address	Property description	Signifi cance	Justification
Tarro	Tarro historic site - Original township	16 Anderson Drive		Local	The Tarro Historic site is the site of the original township of Tarro, and the original site of St Stephens Church and burial ground from 1840. The site has local historical significance as a place of first settlement of the area and is associated with Edward Sparkes, the original grantee. The site has local associative significance with the development of a settlement on high land to the west of the Hunter River and may contain relics of the period. Update Heritage Map Sheet HER_001C to reflect new additional item.
Wickham	RA Ritchie and Sons and Hudson Bros Engineer- ing (former Industrial Site)	20 Greenway Street		Local	 Item I682 is an archaeological site not an item as it is currently listed in the LEP. This amendment aims to correct an anomaly. Update Heritage Map Sheet HER_004FA to reflect new additional item.

Part 3 – Justification

Section A - Need for the planning proposal

1. Is the planning proposal a result of any strategic study or report?

The subject heritage listings and recommendations were the result of various heritage study reports prepared on behalf of Council by heritage consultants. The studies include the City Wide Heritage Study 1997 and the New Lambton Heritage Study Review, Heritas, 2011. Two of the proposed heritage items were assessed as part of the draft Stockton Community Heritage Study, prepared for the Stockton Residents' Association by CoAssociates in 2008. Each of these studies has applied the best practice guidelines of the NSW Heritage Council and the items are assessed against the NSW State Heritage Criteria.

2. Is the planning proposal the best means of achieving the objectives or intended outcomes, or is there a better way?

Yes, the planning proposal is the best means of achieving the objectives and outcomes. Amending Newcastle LEP 2012 is the only way of altering the schedule and maps. All the matters covered by this planning proposal relate to statutory issues under Part 3 of the *Environmental Planning and Assessment Act*.

Section B - Relationship to strategic planning framework

3. Is the planning proposal consistent with the objectives and actions contained within the applicable regional or sub-regional strategy (including the Sydney Metropolitan Strategy and exhibited draft strategies)?

Lower Hunter Regional Strategy (2006)

The Lower Hunter Regional Strategy applies to the land. The aim of this Strategy is to ensure that adequate land is available to accommodate the projected housing and employment growth in the Hunter Region over the next 25 years.

The protection of Cultural Heritage is outlined in section 12 of this strategy with two key actions including:

"The importance of the historic cultural landscapes of the Region and their contribution to the Lower Hunter's unique sense of place are recognised and protected throughout the planning process... All places, precincts and landscapes of cultural heritage significance in the Region are identified and protected in planning instruments" (page 41 LHRS).

The planning proposal is consistent with these actions.

Draft Hunter Regional Plan and Draft Plan for Growing Hunter City (2015)

The draft Regional Plans do not contain specific directions or actions in relation to protecting built heritage in Newcastle. However, they do mention that natural, cultural and built heritage exists in Newcastle and the Hunter Region.

The draft Plan for growing Hunter City, states that future growth should "sustain the inner urban character, human scale and heritage of its diverse centres and neighbourhoods" and that consultation with the community and industries be undertaken to ensure this occurs properly.

4. Is the planning proposal consistent with the local council's Community Strategic Plan, or other local strategic plan?

Newcastle 2030 Community Strategic Plan (updated in 2013)

Council adopted the Newcastle 2030 Community Strategic Plan (CSP) in February 2011. The planning proposal primarily aligns to the strategic direction 'Open and Collaborative Leadership' identified within the CSP.

Compliance with the LEP amendment process, in particular section 57 – community consultation of the *Environmental Planning and Assessment (EP&A) Act 1979*, will assist in achieving the strategic objective; "Consider decision-making based on collaborative, transparent and accountable leadership" and the identified strategy 7.2b, which states: "Provide opportunities for genuine and representative community engagement in local decision making".

The Newcastle community strongly expressed aspirations for the following in the preparation of the CSP:

Objective 3.2 - Culture, heritage and place are valued, shared and celebrated;

Objective 5.1 - A built environment that maintains and enhances our sense of identity;

Objective 6.1 - A culture that supports and encourages innovation and creativity at all levels.

The planning proposal is consistent with these objectives.

Newcastle Local Planning Strategy (2015)

The Local Planning Strategy contains the following principles:

P8. Development will protect culture, heritage and place.

P12. The **built environment will maintain and enhance the City's identity** by protecting and enhancing heritage buildings, streetscapes, views and key features as well as encouraging building innovation that respects the scale and bulk of the existing urban fabric.

The planning proposal is consistent with the Local Planning Strategy which was prepared in accordance with the CSP and Newcastle community in 2015.

Newcastle Heritage Policy (2013)

The Heritage Policy underpins the identification, preservation, conservation, celebration and promotion of the City's rich cultural heritage, based on the principles of the Burra Charter and best practice.

The Policy recognises the importance and diversity of heritage, including: Aboriginal heritage, buildings, structures, precincts, streetscapes, monuments, memorials, moveable heritage, industrial and maritime relics, trees, archaeological sites and artefacts, items in institutional collections, and the cultural landscapes that comprise the environment of the Newcastle local government area.

The Policy is aligned with the Newcastle 2030 Community Strategic Plan, the Heritage Council of NSW Local Government Heritage Guidelines 2002, the NSW Heritage Office Recommendations for Local Council Heritage Management 2001 (revised 2009) and the Department of Environment and Climate Change NSW Due Diligence Code of Practice for the Protection of Aboriginal Objects in NSW 2010.

The planning proposal is consistent with Council's Heritage Policy and NSW legislation.

Newcastle's Heritage Strategy 2013-2017 (2013)

The vision for heritage in Newcastle is:

"As we move towards 2030, the City of Newcastle will be a leader in local government heritage management by providing outstanding services to the community in a manner which is economically sustainable and respects the diversity and significance of local heritage to the people of Newcastle. The City of Newcastle's heritage assets will be well managed and presented, reinforcing the city's attractiveness as a heritage tourism destination and strengthening its reputation as a smart, liveable and sustainable city."

The Heritage Strategy includes actions in relation to assessing potential heritage items on a bi-annual basis and report to council for consideration for exhibition and community consultation. It also requires annual housekeeping reviews of the Heritage Schedule in the LEP and the preparation of planning proposals to keep the LEP heritage schedule up to date as required.

The planning proposal is consistent with Council's Heritage Strategy.

5. Is the planning proposal consistent with applicable State Environmental Planning Policies?

Consistency (of the planning proposal) with State Environmental Planning Policies is outlined in the table below.

Table 1 - Consideration of State Environmental Planning Policies

Name of SEPP	Applicable	Consistency
SEPP No 1 (Development Standards)	No	N/A
SEPP No 14 (Coastal Wetlands)	No	N/A
SEPP No 15 (Rural Landsharing Communities)	No	N/A
SEPP No 19 (Bushland in Urban Areas)	No	N/A
SEPP No 21 (Caravan Parks)	No	N/A
SEPP No 26 (Littoral Rainforests)	No	N/A
SEPP No 29 (Western Sydney Recreation Area)	No	N/A
SEPP No 30 (Intensive Agriculture)	No	N/A
SEPP No 32 (Urban Consolidation)	No	N/A
SEPP No 33 (Hazardous and Offensive Development)	No	N/A
SEPP No 36 (Manufactured Home Estates	No	N/A
SEPP No 39 (Spit Island Bird Habitat)	No	N/A
SEPP No 44 (Koala Habitat Protection)	No	N/A
SEPP No 47 (Moore Park Showground)	No	N/A
SEPP No 50 (Canal Estate Development)	No	N/A
SEPP No 52 (Farm Dams and Other Works in Land and Water Management Plan Areas)	No	N/A

Name of SEPP	Applicable	Consistency
SEPP No 55 (Remediation of Land)	No	N/A
SEPP No 59 (Central Western Sydney Economic and Employment Area)	No	N/A
SEPP No 62 (Sustainable Aquaculture)	No	N/A
SEPP No 64 (Advertising and Signage)	No	N/A
SEPP No 65 (Design Quality of Residential Flat Development)	No	N/A
SEPP No 70 Affordable Housing (Revised Schemes)	No	N/A
SEPP No 71 (Coastal Protection)	No	N/A
SEPP (Affordable Rental Housing) 2009	No	N/A
SEPP (Building Sustainability Index: BASIX) 2004	No	N/A
SEPP (Exempt and Complying Development Codes) 2008	Yes	This planning proposal includes the change of address of some items listed within Schedule 5 Environmental Heritage, which may impact on the land to which the Exempt and Complying Development Codes apply. Furthermore this planning proposal removes two current items, meaning these sites may have additional codes applying.
SEPP (Housing for Seniors or People with a Disability) 2004	No	N/A
SEPP (Infrastructure) 2007	No	N/A
SEPP (Kosciuszko National Park—Alpine Resorts) 2007	No	N/A
SEPP (Major Development) 2005	No	N/A
SEPP (Mining, Petroleum Production and Extractive Industries) 2007	No	N/A
SEPP (Rural Lands) 2008	No	N/A
SEPP (State and Regional Development) 2011	No	N/A
SEPP (Sydney Region Growth Centres) 2006	No	N/A
SEPP (Three Ports) 2013	No	N/A
SEPP (Urban Renewal) 2010	No	N/A
SEPP (Western Sydney Employment Area) 2009	No	N/A
SEPP (Western Sydney Parklands) 2009	No	N/A

6. Is the planning proposal consistent with applicable Ministerial Directions (s.117 directions)?

Consistency (of the planning proposal) with applicable s117 Ministerial Directions is outlined in the table below.

Table 2 - Consideration of Section 117 Directions

S117 Direction	Applicable	Consistent
1. Employment and Resources		
1.1 Business and Industrial Zones	Yes	Yes, the planning proposal is of minor significance.
1.2 Rural Zones	No	N/A
1.3 Mining, Petroleum Production and Extractive Industries	No	N/A
1.4 Oyster Aquaculture	No	N/A
1.5 Rural Lands	No	N/A
2. Environment and Heritage		
2.1 Environment Protection Zones	No	N/A
2.2 Coastal Protection	No	N/A
2.3 Heritage Conservation	Yes	Yes, the planning proposal seeks to facilitate the conservation of items, places, buildings, works, and relics in relation to the historical, scientific, cultural, social, archaeological, architectural, natural or aesthetic value of the item, area, object or place.
2.4 Recreation Vehicle Areas	No	N/A
3. Housing, Infrastructure and Urban Dev	velopment	
3.1 Residential Zones	Yes	Yes, the planning proposal is of minor significance.
3.2 Caravan Parks and Manufactured Home Estates	No	N/A
3.3 Home Occupations	No	N/A
3.4 Integrating Land Use and Transport	No	N/A
3.5 Development Near Licensed Aerodromes	No	N/A
3.6 Shooting Ranges	No	N/A
4. Hazard and Risk		
4.1 Acid Sulfate Soils	No	N/A
4.2 Mine Subsidence and Unstable Land	No	N/A
4.3 Flood Prone Land	No	N/A
4.4 Planning for Bushfire Protection	No	N/A
5. Regional Planning		
5.1 Implementation of Regional Strategies	No	N/A

S117 Direction	Applicable	Consistent			
5.2 Sydney Drinking Water Catchments	No	N/A			
5.3 Farmland of State and Regional Significance on the NSW Far North Coast	No	N/A			
5.4 Commercial and Retail Development along the Pacific Highway, North Coast	No	N/A			
5.8 Second Sydney Airport: Badgerys Creek	No	N/A			
5.9 North West Rail Link Corridor Strategy	No	N/A			
6. Local Plan Making					
6.1 Approval and Referral Requirements	Yes	Yes, the planning proposal does not include any provisions that require the concurrence, consultation or referral of development applications to a Minister or public authority.			
6.2 Reserving Land for Public Purposes	No	N/A			
6.3 Site Specific Provisions	No	N/A			
7. Metropolitan Planning	<u> </u>				
7.1 Implementation of the Metropolitan Plan for Sydney 2036	No	N/A			

Section C - Environmental, social, and economic impact

7. Is there any likelihood that critical habitat or threatened species, populations or ecological communities, or their habitats, will be adversely affected as a result of the proposal?

The proposal is unlikely to have any impacts.

8. Are there any other likely environmental effects as a result of the planning proposal and how are they proposed to be managed?

The proposal is unlikely to have any impacts.

9. Has the planning proposal adequately addressed any social and economic effects?

This planning proposal seeks to protect Newcastle's heritage in an economically sustainable way. Ongoing management and protection of Newcastle's heritage will assist making the city attractive to visitors, businesses and potential residents and strengthen "its reputation as a smart, liveable and sustainable city" (Heritage Strategy, 2013).

Section D - State and Commonwealth interests

10. Is there adequate public infrastructure for the planning proposal?

This is not relevant for this proposal.

11. What are the views of State and Commonwealth public authorities consulted in accordance with the gateway determination?

No State and Commonwealth public authorities have been consulted at this stage but will be carried out in accordance with the requirements of the gateway determination.

Part 4 – Mapping

The planning proposal seeks to amend the Heritage Maps within Newcastle LEP 2012 in accordance with the following matrix. Those sheets designated by an "X" are to be amended as a result of this planning proposal (eg. FSR_001C)

	FSR	LAP	LZN	WRA	ASS	HOB	LSZ	LRA	CL1	HER	URA
001											
001A											
001B											
001C										X	
001D											
002											
002A											
002B											
002C										X	
002D											
002E											
002F										X	
002G											
002H											
003											
004											
004A										X	
004B											
004C										X	
004D											
004E											
004F											
004FA										X	
004G										X	
004H											
0041											
004J										X	
004K										X	

Map Codes:	FSR	=	Floor Space Ratio map
	LAP	=	Land Application Map
	LZN	=	Land Zoning Map
	WRA	=	Wickham Redevelopment Area Map
	ASS	=	Acid Sulfate Soils Map
	HOB	=	Height of Buildings Map
	LSZ	=	Lot Size Map
	LRA	=	Land Reservation Acquisition Map
	CL1	=	Key Sites Map & Newcastle City Centre Map
	HER	=	Heritage Map
	URA	=	Urban Release Area Map

See **Appendices B to E** to view any mapping amendments.

Part 5 – Community Consultation

The planning proposal is considered as low impact in accordance with the Department of Planning's guidelines, 'A guide to preparing local environmental plans'. However, since the planning proposal recommends a small number of new items and archaeological sites for inclusion in Schedule 5 Environmental Heritage of the LEP, it is proposed that the planning proposal will be publicly exhibited for a 28 day period, to ensure appropriate consultation is undertaken with affected property owners.

Part 6 – Project Timeline

The project is expected to be completed within nine months from Gateway Determination. The following timetable is proposed:

Task	Planning Proposal Timeline								
	May 16	Jun 16	Jul 16	Aug 16	Sep 16	Oct 16	Nov 16	Dec 16	Jan 17
Issue of Gateway Determination	Χ	Х							
Prepare any outstanding studies			N/A						
Consult with required State Agencies			Χ	Χ					
Exhibition of planning proposal and technical studies					Х	Х			
Review of submissions and preparation of report to Council							Х		
Report to Council following exhibition								Χ	
Planning Proposal sent back to Department requesting that the draft LEP be prepared									Χ

Planning Proposal to amend Newcastle LEP 2012



Heritage Amendments

Appendix A - Interiors Notation

KEY

- Black designates items which require the interiors notation
- Items in red text do not need interiors notation

Part 1 Heritage items

Suburb	Item name	Address	Property description	Significance	Item no
Adamstown	Adamstown Post Office	195 Brunker Road	Lot 1, DP 222812	Local	I1
Adamstown	Former Adamstown Public School	201 Brunker Road	Lot 3263, DP 822183	Local	I2
Adamstown	Adamstown Uniting Church	228 Brunker Road	Lot 12, DP 1116777	Local	I3
Adamstown	Nag's Head Hotel	268 Brunker Road	Lot B, DP 319138	Local	I4
Adamstown	Kitchener Hall	269 Brunker Road	Lot 2, DP 227081	Local	I5
Adamstown	Adamstown RSL Memorial Hall	278 Brunker Road	Lot 2, DP 1002163	Local	I6
Adamstown	Former rifle range	351 Brunker Road	Lot 1021, DP 1055066	Local	I7
Adamstown	Adamstown signal box	Corner Glebe Road and Park Avenue	Railway land	Local	18
Adamstown	Adamstown Park	504–506 Glebe Road	Lot 391, Lots 1779–1782, Lots 1969–1977, Part Lot 3156 and Lot 3174, DP 755247; Lot 7029, DP 1052825; Lot 7027, DP 1052831; Lot 7028, DP 1052826; Lot 7310, DP 1144733	Local	19
Adamstown	Gates Hotel	660 Glebe Road	Lots 7 and 8, Section A, DP 2347	Local	I10
Adamstown	St Columba Primary School	153 Lockyer Street	Part Lot 35 and Lots 36–45, Section 7, DP 1141	Local	I11
Adamstown	Former church	153 Lockyer Street	Part Lot 35 and Lots 36–45 Section 7, DP 1141	Local	I12
Adamstown	Police Residence	65 Narara Road	Lot 3276, DP 823771	Local	I13
Adamstown	Adamstown Police Station	67 Narara Road	Lot 3277, DP 823771	Local	I14
Adamstown	Pedestrian bridge	Park Avenue	Railway land	Local	I15
Adamstown	Adamstown Railway Station	10 Park Avenue	Railway land	Local	I16
Adamstown	New Redhead Estate Coal Co's Railway	29 Park Avenue	Lot 5, DP 589266; Lots 1 and 2, DP 1110401	Local	I17
Adamstown	Adamstown Masonic Hall	151 Teralba Road	SP 82038	Local	I18
Adamstown	Former Royal Standard Hotel	67 Victoria Street	Lot 100, DP 715282	Local	I19
Bar Beach	Kamarem Court (residential units)	289–293 Darby Street	SP 12800	Local	I20
Bar Beach	Former King Edward's Girls' Home	313 Darby Street	Lot 11, DP 1082583; Lot 2665, DP 755247	Local	I21
Bar Beach	Shed	334A Darby Street	Lot 100, DP 883543	Local	I22
Bar Beach	Cooks Hill Surf Life Saving Memorial	1 Kilgour Avenue	Part Lot 258, DP 755247	Local	I24
Bar Beach	Empire Park	1 Kilgour Avenue	Part Lot 258, DP 755247	Local	I23

Suburb	Item name	Address	Property description	Significance	Item no
Bar Beach	Reid Park Tennis Clubhouse and tennis courts	1–7 Kilgour Avenue	Part Lot 258 and Lot 3140, DP 755247	Local	I25
Bar Beach	Empire Park Bowling Club fence	29 Kilgour Avenue	Lot 3141, DP 755247	Local	I26
Bar Beach Bar Beach	Electrical Substation Cooks Hill Surf Life Saving Club	17 Light Street 107–109 Memorial Drive	Lot 2, DP 37815 Part Lot 258, DP 755247	Local Local	I27 I28
Bar Beach	Residence	10 Parkway Avenue	Lot 2, DP 513566	Local	I29
Bar Beach	Parkhurst Flats	17 Parkway Avenue	Lot 25, DP 32532	Local	I30
Bar Beach	Residential units	23 Parkway Avenue	SP 22152	Local	I31
Bar Beach	Acropolis (residential units)	•	SP 33214	Local	I32
Bar Beach	Brooklyn Court (residential units)	6 Tooke Street	SP 9251	Local	I33
Beresfield	Newcastle Crematorium	176 Anderson Drive	Lot 10, DP 1114807; Lot 17, DP 1140445; Lot 11, DP 553141	Local	I34
Beresfield	Beresfield Public School	181 Anderson Drive	Lot 1, DP 782678; Lot 1, DP 544214; Lots 182–184, 188 and 189, Section B, DP 12628	Local	I35
Birmingham Gardens	The Regal Cinema	4 Moore Street	Lots 90 and 91, DP 12691	Local	I36
Broadmeadow	Remnant plantings— District Park	Bavin Road	Road reserve	Local	I37
Broadmeadow	Fire Station— Hamilton	9 Belford Street	Lot 1, DP 77912	Local	I38
Broadmeadow	English & Australian Copper Co (industrial site)	16 Broadmeadow Road	Lot 1, DP 530737; Lot 218, DP 805924; Lot 221, DP 1012345	Local	I40
Broadmeadow	Former Lambton Colliery Railway (relic)	16 Broadmeadow Road	Lot 1, DP 530737; Lot 221, DP 1012345	Local	I41
Broadmeadow	Goninans (industrial site)	16 Broadmeadow Road	Lot 1, DP 530737; Lot 218, DP 805924; Lot 221, DP 1012345	Local	I39
Broadmeadow	Sunnyside Hotel	20 Broadmeadow Road	Lot 216, DP 777695	Local	I42
Broadmeadow	St Lawrence O'Toole Church	127–131 Broadmeadow Road	Lot 1, DP 184402; Lot 2234, DP 664791; Lots 2231 and 2233, DP 755247; Lots 1 and 2, DP 926701	Local	I43
Broadmeadow	Arthur Park	93A Brunker Road	Lot 1807, DP 755247	Local	I44
Broadmeadow	Broadmeadow Locomotive Depot offices	25 Cameron Street	Lot 51, DP 1067381	Local	I45
Broadmeadow	Broadmeadow Locomotive Depot	25 and 35 Cameron Street	Lot 51, DP 1067381; Lot 27, DP 1147480	State	I46
Broadmeadow	Newcastle Showground	1A Curley Road	Lots 2248–2264, 2326, 2498 and 2583, DP 755247; Lots 7302 and 7303, DP 1143612; Lot A, DP 186497	Local	I47

Suburb	Item name	Address	Property description	Significance	Item no
Broadmeadow	Broadmeadow Racetrack site	100 Darling Street	Lot 13, DP 227704	Local	I48
Broadmeadow	Former Broadmeadow Aero Club (incorporating former main hangar and preparation bay building)	2 Denney Street	Lot 2, DP 578356	Local	I49
Broadmeadow	Fig trees in median strip	Dumaresq Street		Local	I50
Broadmeadow	Broadmeadow Railway Station	36 Graham Road	Lot 1, DP 1133966	Local	I51
Broadmeadow	Bridge over Graham Road	Lambton Road		Local	I52
Broadmeadow	Broadmeadow Primary School	115 Lambton Road	Lot 2525, DP 755247	Local	I53
Broadmeadow	Former Locomotive Depot workers accommodation	1B Newton Street	Lot 26, DP 1147480	Local	I54
Carrington	Former Carrington Club Hotel	83–85 Bourke Street	Lot 1, Section 38, DP 300	Local	I55
Carrington	Connolly Park War Memorial Gate	Corner Cowper Street North and Fitzroy Street		Local	I56
Carrington	Club Hotel	26 Cowper Street North	Lot 1, DP 79693	Local	I57
Carrington	The Seven Seas Hotel	33 Cowper Street North	Lot 1, DP 102046	Local	I58
Carrington	Palms	Gipps Street		Local	I59
Carrington	Mary McKillop Home	58 Gipps Street	Lot 7, Section 43, DP 758233	Local	I60
Carrington	St Francis Xavier Catholic Church	60 Gipps Street	Lot 8A, Section 43, DP 755247	Local	I61
Carrington	Date palms	Hargrave Street		Local	I62
Carrington	Former Council Chambers	1A Hargrave Street	Lot 1, Section 51, DP 755247	Local	I63
Carrington	Mathieson Street Terraces	2–18 Mathieson Street	Lot 1, DP 910260; Lot 1, DP 911036; Lots 1–3 and 5–8, DP 8631; Part Lot 4, DP 8631	Local	I65
Carrington	Carrington Fire Station	51 Young Street	Lot 4, Section 36, DP 755247	Local	I66
Carrington	Carrington Public School	88 Young Street	Lots 1–3, DP 4715; Lots 6–8, Section 37, DP 758233	Local	I67
Carrington	Everyone's Theatre	92A Young Street	SP 73131	Local	I68
Carrington	St Thomas' Anglican Church	95A Young Street	Lot 322, DP 1102421	Local	I69
Carrington	Carrington Post Office	97 Young Street	Lot 111, DP 1131225	Local	I70
Carrington	Quambi (residence)	110 Young Street	Lot 2, DP 3687	Local	I71
Carrington	Almora (residence)	112 Young Street	Lot 3, DP 3687	Local	I72
Carrington	Shop	121 Young Street	Lot 2, DP 312270	Local	I73
Carrington	Carrington House (residence)	130 Young Street	Lot 1, DP 179625	Local	I74
Carrington	Oriental Hotel	132 Young Street	Lot 10, DP 656932	Local	I75

Suburb	Item name	Address	Property description	Significance	Item no
Carrington	Former Glasgow Arms Hotel	140 Young Street	Lots 37–39, DP 78	Local	I76
Carrington	Cosmopolitan Hotel	151 Young Street	Lot 1, DP 923985	Local	I77
Cooks Hill	Residential units	26 Brooks Street	SP 52934	Local	I78
Cooks Hill	Strathearn Terrace Group	92–98 Bull Street	Lot 1, DP 715763; Lot 1, DP 194245; Lots 1 and 2, DP 739440	Local	I79
Cooks Hill	Residence	30 Corlette Street	Lot 640, DP 630631	Local	I80
Cooks Hill	Horse trough	Corner Darby and Young Streets		Local	I81
Cooks Hill	Former St Hilda's Hostel	250 Darby Street	Lot 2, DP 872146	Local	I82
Cooks Hill	Normanton (residence)	37 Dawson Street	Lot 112, DP 815683	Local	I83
Cooks Hill	Terraces	111–113 Dawson Street	Lots 100 and 101, DP 557432	Local	I84
Cooks Hill	Nickimble Terrace Group	115–123 Dawson Street	Lots 10–14, DP 244348	Local	I85
Cooks Hill	Former railway overpass	Laman Street		Local	I86
Cooks Hill	Newcastle War Memorial Cultural Centre	1 Laman Street	Lots 4–10, DP 1122031	Local	I87
Cooks Hill	Former signalman's cottage	12 Laman Street	Lot 12, DP 150135	Local	I88
Cooks Hill	St Andrew's Presbyterian Church	12 Laman Street	Lot 1011, DP 1132786	Local	I89
Cooks Hill	Baptist Tabernacle	25 Laman Street	Lot 1, DP 1134280	Local	I90
Cooks Hill	Von Bertouch Galleries building	61 Laman Street	Lot 101, DP 1130585; Lot 21, DP 825796	Local	I91
Cooks Hill	Cooks Hill Special School	100–102 Laman Street	Lots 250 and 251, DP 749870	Local	I92
Cooks Hill	Dr Watkins House	64 Parkway Avenue	Lots 125 and 126, DP 37825	Local	I93
Cooks Hill	Residence	79 Parkway Avenue	Lot 115, DP 154294	Local	I94
Cooks Hill	St John's Church, hall and grounds	1B Parry Street	Lot 1, DP 872146	State	I95
Cooks Hill	Thorns Terrace	45 Railway Street	Lot 101, DP 554480	Local	I96
Cooks Hill	Thorns Terrace	47 Railway Street	Lot 102, DP 554480	Local	I97
Cooks Hill	Thorns Terrace	49 Railway Street	Lot 103, DP 554480	Local	I98
Cooks Hill	Thorns Terrace	51 Railway Street	Lot 104, DP 554480	Local	I99
Cooks Hill	Thorns Terrace	53 Railway Street	Lot 1, DP 745052	Local	I100
Cooks Hill	Thorns Terrace	55 Railway Street	Lot 1, DP 198284	Local	I101
Cooks Hill	Thorns Terrace	57 Railway Street	Lot 1, DP 998338	Local	I102
Cooks Hill	Thorns Terrace	59 Railway Street	Lot 8, DP 137527	Local	I103
Cooks Hill	Terrace	92-94 Railway Street	Lot 10, DP 1099263	Local	I104
Cooks Hill	Terrace	39 Union Street	Lot 761, DP 626207	Local	I105
Cooks Hill	Terrace	41 Union Street	Lot 760, DP 626207	Local	I106
Cooks Hill	Terrace	43 Union Street	Lot 43, DP 1128416	Local	I107
Cooks Hill	Fire station	44 Union Street	Lot 1, DP 77102	Local	I108
Cooks Hill	Terrace	45 Union Street	Lot 1, DP 197740	Local	I109
Cooks Hill	Leslieville (former residence)	63 Union Street	Lot 1, DP 1127749	Local	I110

Suburb	Item name	Address	Property description	Significance	Item no
Elermore Vale	Jubilee ventilation shaft (Wallsend Colliery)	124 Cardiff Road	Lot 20A, DP 17677	Local	I111
Elermore Vale	Former West Wallsend Steam Tram Line	Glendale to Wallsend	l	Local	I112
Hamilton	Station buildings and signal box	1A Beaumont Street	Railway land	State	I113
Hamilton	Sydney Junction Hotel	8 Beaumont Street	Lot X, DP 374327; Lot 1, DP 86246; Lot 11, DP 89305	Local	I114
Hamilton	Former Masonic Hall	104 Beaumont Street	Lot 77, DP 700187	Local	I115
Hamilton	Wesley Church	152 Beaumont Street	Lot 100, DP 1157770	Local	I116
Hamilton	Wesley Church gates and fence	152 Beaumont Street	Lot 100, DP 1157770	Local	I117
Hamilton	Terrace (including iron fence and gate)	21 Cameron Street	Lot 1, DP 744660	Local	I118
Hamilton	Date palms	Chaucer Street		Local	I119
Hamilton	Former steam tramshed	89 Denison Street	Lot 112, DP 1005089	Local	I120
Hamilton	War Memorial (Steam Tram Memorial)	89 Denison Street	Lot 112, DP 1005089	Local	I121
Hamilton	Former Hamilton Hotel	100 Denison Street	Lot 1, DP 75471	Local	I122
Hamilton	Exchange Hotel	125–127 Denison Street	Lot 1, DP 76276	Local	I123
Hamilton	Hotel Bennett	146 Denison Street	Lot 1, DP 1046949	Local	I124
Hamilton	St Peter's Anglican Church	148 Denison Street	Lot 2, DP 1132328	Local	I125
Hamilton	AA Company House	195 and 195A–197 Denison Street	Lots 211 and 212, DP 1122139; Lot 3, DP 153592	State nominated	d I126
Hamilton	Hamilton Public School	1A Dixon Street	Lot 2, DP 809375	Local	I127
Hamilton	Residence	4 Eddy Street	Lot 29, DP 1042831	Local	I128
Hamilton	Residence	6 Eddy Street	Lot 28, DP 1105257	Local	I129
Hamilton	Residence	8 Eddy Street	Lot 27, DP 770646	Local	I130
Hamilton	Residence	10 Eddy Street	Lot 26, DP 996741	Local	I131
Hamilton	Residence	12 Eddy Street	Lot 1, DP 780907	Local	I132
Hamilton	Residence	14 Eddy Street	Lot 24, DP 735930	Local	I133
Hamilton	Residence	16 Eddy Street	Lot 1, DP 795000	Local	I134
Hamilton	Residence	18 Eddy Street	Lot 1, DP 194918	Local	I135
Hamilton	Anona (residence including front fence)	36 Gordon Avenue	Lot 11, DP 708981	Local	I136
Hamilton	Residence	44 Hudson Street	Lot 1, DP 1041498	Local	I137
Hamilton	Former Hely Brothers Pty Ltd office	48 Hudson Street	Lot 1, DP 1047860	Local	I138
Hamilton	Former flour mill	56 Hudson Street	SP 58951	Local	I139
Hamilton	Former Hamilton Volunteer Fire Station		Lot 1, DP 194909	Local	I140
Hamilton	Former police station	57 James Street	Lot 1, DP 795449	Local	I141
Hamilton	Hamilton Post Office	56 Lindsay Street	Lot 2862, DP 755247	Local	I142
Hamilton	Fettercairn (former residence and hospital)	65 Lindsay Street	Lot 1, DP 194569	Local	I143

Suburb	Item name	Address	Property description	Significance	Item no
Hamilton	Former nurses home	66 Lindsay Street	Lot 1, DP 799840	Local	I144
Hamilton	Chelsea (residence)	68 Lindsay Street	Lot E, DP 447913	Local	I145
Hamilton	Hamilton Nursing Home	22–24 Samdon Street	Lots 5–7, DP 558137	Local	I146
Hamilton	Hamilton Hotel	71 Tudor Street	Lot 351, DP 585827	Local	I147
Hamilton	Scots Kirk Presbyterian Church	94 Tudor Street	Lot 101, DP 837017	Local	I148
Hamilton	Former Bank of New South Wales	103 Tudor Street	Lot 100, DP 624615	Local	I149
Hamilton	Anzac House (former Mechanics Institute)	117 Tudor Street	Lots 2 and 3, DP 524404	Local	I150
Hamilton	Fountain Monument— Gregson Park	- 130A Tudor Street	Lot 101, DP 1079979	Local	I155
Hamilton	Gregson Park	130A Tudor Street	Lots 101 and 102, DP 1079979	Local	I151
Hamilton	John William Parsons Monument	130A Tudor Street	Lots 101 and 102, DP 1079979	Local	I152
Hamilton	Steel Street gates— Gregson Park	130A Tudor Street	Lot 101, DP 1079979	Local	I156
Hamilton	Tudor Street gates— Gregson Park	130A Tudor Street	Lot 101, DP 1079979	Local	I153
Hamilton	War Memorial— Gregson Park	130A Tudor Street	Lot 101, DP 1079979	Local	I154
Hamilton	Wesley Church Hall	21 William Street	Lot 1, DP 1135615	Local	I157
Hamilton East	House (including front fence)	58 Denison Street	Lot 1, DP 770590	Local	I158
Hamilton East	House	60 Denison Street	Lot 1, DP 744771	Local	I159
Hamilton East	Newcastle District Ambulance Station	77 Denison Street	Lot 183, DP 539432	Local	I160
Hamilton East	Fig trees	Stewart Avenue		Local	I161
Hamilton North	Gas Co site—remnant gardens	1 Chatham Road	Lot 1, DP 79057; Lot 270, DP 812689	Local	I162
Hamilton North	Newcastle Gas Co office	1 Chatham Road	Lot 270, DP 812689	Local	I163
Hamilton North	Pump house and fence	1 Chatham Road	Lot 270, DP 812689	Local	I164
Hamilton North	Pipeline Clifton Bros (former residence)	5–7 Chatham Road	Lot 1, DP 77996	Local	I166
Hamilton North	Shell Company of Australia (industrial site)	5–7 Chatham Road	Lot 1, DP 77996	Local	I165
Hamilton North	Richardson Park	16 Chatham Road	Lot 1836, DP 1086890	Local	I167
Hamilton North	ELMA Factory	54 Clyde Street	Lot 102, DP 1024980	Local	I168
Hamilton South	Learmonth Park	80A Gordon Avenue	Lot 21, DP 95334	Local	I169
Hamilton South	Learmonth Park— pillars	80A Gordon Avenue	Lot 21, DP 95334	Local	I170
Hamilton South	AA Company display home	141 Gordon Avenue	Lot 1, DP 1083659	Local	I171
Hamilton South	The Gables (residence)	152 Gordon Avenue	Lot 54, DP 662931	Local	I172
Hamilton South	AA Company display home	154 Gordon Avenue	Lot 1, DP 797151	Local	I173
Hamilton South	Newcastle High School	25A National Park Street	Lot 1, DP 150725; Lot 1, DP 575171; Lot 1, DP 794827	Local	I174

Suburb	Item name	Address	Property description	Significance	Item no
Hamilton South	House	135 Parkway Avenue	Lot 90, DP 37549	Local	I175
Hexham	Railway station	Maitland Road	Railway land	Local	I176
Hexham	Former Travellers Rest Hotel	23 Maitland Road	Lot 1, DP 659925	Local	I177
Hexham	Oak Factory	189 Maitland Road	Lot 2, DP 802350	Local	I178
Hexham	Hannel Family Vault	398B Maitland Road	Lot 1, DP 974950	Local	I179
Hexham	Hexham Shipbuilding Yards	404 Maitland Road	Lot B, DP 405828	Local	I180
Hexham	Former Uniting Church and Hall	63 Old Maitland Road	Lot 2, DP 546494	Local	I182
Hexham	J & A Brown's Hexham Workshops	100 Old Maitland Road	Lot 11, DP 855330	Local	I183
Hexham	Former Glen Lovett Hall	187 Old Maitland Road	Lot A, DP 157693	Local	I184
Hexham	Former Hexham Public School	227 Old Maitland Road	Lot 102, DP 499013	Local	I185
Hexham	Goninans Administration Building	230 Old Maitland Road	Lot 2, DP 270447	Local	I186
Hexham	Hexham Bridge	Pacific Highway		Local	I187
Islington	Venetia (residence)	111 Albert Street	Lot 1, DP 415171	Local	I188
Islington	Islington RSL Memorial Hall	113 Albert Street	Lot 1, DP 344553	Local	I189
Islington	Terrace	60 Chinchen Street	Lot 1, DP 709948	Local	I190
Islington	Terrace	62 Chinchen Street	Lot 1, DP 136616	Local	I191
Islington	Terrace	64 Chinchen Street	Lot 1, DP 1031915	Local	I192
Islington	Terrace	66 Chinchen Street	Lot 1, DP 195202	Local	I193
Islington	Terrace	68 Chinchen Street	Lot 5, DP 1083039	Local	I194
Islington	Terrace	70 Chinchen Street	Lot 1, DP 779533	Local	I195
Islington	Islington Junction Box	Clyde Street	Railway land	Local	I196
Islington	Hamilton Station Hotel	6 Fern Street	Lot 1, DP 75464	Local	I197
Islington	Former Dick Bros Engineering Building	62 Fern Street	Lots 1–4, DP 782730	Local	I198
Islington	Public school (including trees)	17 Hubbard Street	Lot 2, DP 797777	Local	I199
Islington	Residence	22 Maitland Road	Lot C, DP 334618	Local	I200
Islington	Former Regent Picture Theatre	80 Maitland Road	Lot 1, DP 88359	Local	I201
Islington	Islington Park	151A Maitland Road	Lot 3182, DP 257283; Lots 7067 and 7068, DP 1077048; Lot 1, DP 337010; Lots A and B, DP 37022; Lots 7304 and 7305, DP 1144460	Local	I202
Islington	Winchombe Carson warehouse	14 Milford St	SP 76580	Local	I203
Islington	St Mark's Anglican Church	5 Norfolk Avenue	Lots 1–3, Section B, DP 978072	Local	I204
Islington	St Mark's Rectory	9 Norfolk Avenue	Lot 25, DP 9652; Lot 4, DP 1128692	Local	I205
Islington	Kenilworth (residence)	14 Sheddon Street	Lots 1, 2 and 17, Section G, DP 2331	Local	I206

Suburb	Item name	Address	Property description	Significance	Item no
Jesmond	Marquis of Midlothian Hotel	42 Robert Street	Lot 91, DP 791194	Local	I207
Kooragang	Tongues Tree Fig	Kooragang Nature Reserve		Local	I208
Kooragang	School master's house	200 Kooragang Street	Lot 1, DP 126347	Local	I210
Lambton	Lambton Public School	18 Croudace Street	Lot 1, DP 804236	Local	I211
Lambton	Lambton Fire Station	67 De Vitre Street	Lot 854, DP 755247	Local	I212
Lambton	Former Lambton Police Station and lock-up residence	22 Dickson Street	Lot 2414, DP 755247	Local	I213
Lambton	Post Office	37 Dickson Street	Lot 1, DP 815096	Local	I214
Lambton	Bethal Congregational Church	43A Dickson Street	Lot 56, DP 777623	Local	I215
Lambton	Convent of Mercy	69A Dickson Street	Lot 1, DP 907508; Lot 1, DP 907509; Lot 4, DP 904662; Lots 5 and 6, Section C, DP 3	Local	I216
Lambton	St John's Catholic Church	82 Dickson Street	Part Lot 6, Section B, DP 3; Lot 16, DP 255158; Lot 1, DP 119115	Local	I217
Lambton	St John's Presbytery	82 Dickson Street	Part Lot 6, Section B, DP 3; Lot 16, DP 255158; Lot 1, DP 119115	Local	I218
Lambton	Lambton Mechanics Institute Hall	68 Elder Street	Lot 330, DP 755247	Local	I219
Lambton	Shopfront	106 Elder Street	Lot 4, DP 813318	Local	I220
Lambton	Le Chalet (residence)	130 Elder Street	Lots 10 and 11, Section F, DP 3	Local	I221
Lambton	Uniting Church	136 Elder Street	Lot 7, Section F, DP 3	Local	I222
Lambton	Lambton Library (former Lambton Municipal Chambers)	50 Howe Street	Lot 7075, DP 1122324	Local	I223
Lambton	Lambton Park	50 Howe Street	Lots 7050 and 7051, DP 1115474; Lot 7053, DP 1109607; Lot 7052, DP 1120463; Lot 7049, DP 1122321; Lots 7075 and 7076, DP 1122324; Lot 7079, DP 1123383; Lot 7077, DP 1120464	Local	I224
Lambton	Drinking fountain— Lambton Park	50 Howe Street	Lot 7049, DP 1122321	Local	I225
Lambton	Gates—Lambton Park	50 Howe Street	Lot 7049, DP 1122321	Local	I226
Lambton	Rotunda—Lambton Park	50 Howe Street	Lot 7049, DP 1122321	Local	I227
Lambton	The Lambton Park Hotel	60 Howe Street	Lot 1, DP 442480	Local	I228
Lambton	Residence	64 Howe Street	Lots A and B, DP 435770	Local	I229
Lambton	Cartrefle (residence)	79 Howe Street	Lot 2, DP 301561	Local	I230
Lambton	Lambton Anglican Rectory		Lot 231, DP 1035097	Local	I231
Lambton	Lambton Anglican Church	18 Morehead Street	Lot 230, DP 1035097	Local	I232

Suburb	Item name	Address	Property description	Significance	Item no
Lambton	Lambton Masonic Hall	22A Morehead Street	Lot 849, DP 755247	Local	I233
Lambton	Kings Theatre (former Coronation Hall)	31 Morehead Street	Lot 2, DP 334833	Local	I234
Lambton	Lambton Pumping Station	307A Newcastle Road	Lot 2, DP 787983	Local	I235
Maryland	Glendor Thomas family grave	79 Callan Avenue	Lot 3, DP 839872	State	I236
Maryland	Styles Grove (former residence and farm buildings)	256 Minmi Road	Lot 611, DP 1034932	Local	I238
Maryland	Styles Grove landscape (Moreton Bay fig trees)	256 Minmi Road	Lot 611, DP 1034932	Local	I237
Maryville	Maryville postal pillar box	Harrison Street		Local	I239
Maryville	Remnant Tuckeroos (trees)	Lewis Street		Local	I240
Mayfield	Residence	28 Bull Street	Lot 1, DP 815609	Local	I241
Mayfield	Residence	74 Bull Street	Lot 2, DP 336905	Local	I242
Mayfield	St Andrew's Church	31A Church Street	Lot 3, DP 544502	Local	I243
Mayfield	St Columban's Church	39 Church Street	Lot 4, DP 509134; Lot 1, DP 165199; Lot 2, DP 165408	Local	I244
Mayfield	St Columban's Presbytery	58 Church Street	Lot 7, DP 1054907; Lots 8–12, Section B, DP 975396	- Local	I245
Mayfield	Bella Vista (former residence)	105 Crebert Street	Lot 141, DP 716312	Local	I246
Mayfield	Former substation	138A Crebert Street	Lot A, DP 164300	Local	I247
Mayfield	Residence	141 Crebert Street	Lot B, DP 37452	Local	I248
Mayfield	Winncourt (residence)	143 Crebert Street	Lot 2, DP 523690	Local	I249
Mayfield	Residence	145 Crebert Street	Lot 145, DP 1077468	Local	I250
Mayfield	Residence	147 Crebert Street	Lot A, DP 160509	Local	I251
Mayfield	Tongarra (residence)	149 Crebert Street	Lot 51, DP 1022725	Local	I252
Mayfield	Former St Andrew's Rectory	5 Durham Street	Lot 2, DP 544502	Local	I253
Mayfield	House and picket fence	41, 41A and 41B Elizabeth Street	Lots 10–12, DP 1079403	Local	I254
Mayfield	House and picket fence	72 Elizabeth Street	Lot A, DP 379045	Local	I255
Mayfield	Trees at site of Catholic School of Christ the King	3 Fitzroy Street	Lot 110, DP 1023101	Local	I256
Mayfield	St John's Presbyterian Church	33A Hanbury Street	Lots 1–3, DP 1134638; Lot 331, DP 1090263	Local	I257
Mayfield	Webb Park	86A Hanbury Street	Lots 1-3, DP 185977	Local	I258
Mayfield	Residence	88 Hanbury Street	Lot 1, DP 332193; Lot 1, DP 127928	Local	I259
Mayfield	Former Hunter Institute of Technology	52 Havelock Street	SP 75114	Local	I260
Mayfield	San Clemente School	78 Havelock Street	Lot 1, DP 818888; Lots 2 and 3, DP 230245	Local	I261
Mayfield	Former Mayfield House	6 Highfield Street	Lot 125, DP 589311	Local	I262

Suburb	Item name	Address	Property description	Significance	Item no
Mayfield	Winahra (residence)	21 Highfield Street	Lot 1, DP 342048	Local	I263
Mayfield	Church house	29–31 Highfield Street	Lot 2, DP 1084180; Lot 1, DP 779724	Local	I264
Mayfield	Mayfield Uniting Church	29–31 Highfield Street	Lot 2, DP 1084180; Lot 1, DP 779724	Local	I265
Mayfield	Simpsons Cottage	64 Industrial Drive	Lot 20, Section B, DP 16844	Local	I266
Mayfield	Residence	15 Kerr Street	Lot 11, DP 537479	Local	I267
Mayfield	Glen Airlie (Arnott residence)	41 Kerr Street	Lot B, DP 378684	Local	I268
Mayfield	Residence	76 Kerr Street	Lot A, DP 360878	Local	I269
Mayfield	Dangar Park	21A Maitland Road	Part Lot 128, DP 755247	Local	I270
Mayfield	Date palms—Dangar Park	21A Maitland Road	Part Lot 128, DP 755247	Local	I271
Mayfield	Beauford Hotel	39 Maitland Road	Lot 100, DP 1086847	Local	I272
Mayfield	The Coliseum (commercial building)	118 Maitland Road	Lot 1, DP 1068015	Local	I273
Mayfield	Stag & Hunter Hotel	185 Maitland Road	Lot 1, DP 80473	Local	I274
Mayfield	Mayfield Police Station	219–221A Maitland Road	Lot 1, DP 711020; Lot 2, DP 784164	Local	I275
Mayfield	Elladale (former residence)	358 Maitland Road	Lot 1, DP 806145	Local	I276
Mayfield	Burrundulla (residence)	2 Pitt Street	Lot B, DP 161146	Local	I277
Mayfield	Burgman House	4 Pitt Street	Lots A and B, DP 163111	Local	I278
Mayfield	Former Salvation Army Citadel	3 Victoria Street	Lots 21–23, Section H, DP 978483; Lot 24, DP 540764		I279
Mayfield	Redemptorist Monastery	68 Woodstock Street	Lot 4, DP 546404	Local	I280
Mayfield	Remnant monastery garden	68 Woodstock Street	Lot 4, DP 546404	Local	I281
Mayfield East	Mayfield East Public School	34 Crebert Street	Part Lot 225, DP 755247; Lot 1, DP 195848; Lot 2, DP 610699	Local	I282
Mayfield East	Ingall House Group	47 Crebert Street	Lot 211, DP 871588	Local	I283
Mayfield East	Ingall House Group	51 Crebert Street	Lot 1, DP 213056	Local	I284
Mayfield East	Ingall House Group	61 Crebert Street	Lot 13, DP 538578	Local	I285
Mayfield East	Australia Wire Rope Building	6 George Street	Lot 1, DP 577013	Local	I286
Mayfield East	Residence	92 Margaret Street	Lot 23, DP 563077	Local	I287
Mayfield East	Residence	94 Margaret Street	Lot 22, DP 563077	Local	I288
Mayfield West	Former maternity hospital	1 Buruda Street	Lot 2, DP 156246	Local	I289
Mayfield West	Mayfield West Public School	7 Gregson Avenue	Lot 1, DP 795155	Local	I290
Mayfield West	Former migrant camp	609 Maitland Road	Lot 1, DP 369641	State nominated	l I291
Mayfield West	Substation	2C Maud Street	Lot 101, DP 1045169	Local	I292
Mayfield West	Remnant Garden	3 Murray Dwyer Circuit	Lot 51, DP 270249	Local	I692
Merewether	Burwood Inn	77 Berner Street	Lot 1, DP 79791	Local	I293
Merewether	Merewether Baby Health Clinic	25 Caldwell Street	Lot 1, DP 1103114	Local	I294
Merewether	Former Glebe Methodist Church	101 City Road	Lots 33 and 34, Section 7, DP 111240	Local	1295

Suburb	Item name	Address	Property description	Significance	Item no
Merewether	Residence	1A Curry Street	Lot 1, DP 866521	Local	I296
Merewether	Former Racecourse Inn	65 Frederick Street	Lot 200, DP 882970	Local	I297
Merewether	Trialba (residence)	75 Frederick Street	Lot A, DP 155296	Local	I298
Merewether	Beach Hotel	99 Frederick Street	Lot 1, DP 79757	Local	I299
Merewether	Stallards Garage	152 Glebe Road	Lot 1, DP 998577	Local	I300
Merewether	Merewether Uniting Church	176 Glebe Road	Lots 78–80, Section 6, DP 32615	Local	I301
Merewether	Beach pavilion	5 Henderson Parade	Lot 100, DP 1130581	Local	I302
Merewether	Merewether Baths	27 Henderson Parade	Crown Reserve 56146	Local	I303
Merewether	The Ridge (Hillcrest Hospital)	21 Hillcrest Road	Lot 5, DP 260947	State	I304
Merewether	Brown Sisters' Convent	8 Janet Street	Lot 1, DP 210515	Local	I305
Merewether	Holy Family Parish Hall	19 Janet Street (Ridge Street)	Lot 1, DP 547032	Local	I306
Merewether	Residence	8 Kempster Road	Lots 90 and 91, DP 1082365	Local	I307
Merewether	Brynhfryd (residence)	44 Kilgour Avenue	Lot 1, DP 986437	Local	I308
Merewether	Merewether Post Office	36 Llewellyn Street	Lot 152, DP 772098	Local	I309
Merewether	Merewether Fire Station	39 Llewellyn Street	Lot 390, DP 1131844	Local	I310
Merewether	St Augustine's Anglican Church	43 Llewellyn Street	Lots 8–9, Section 6, DP 111239; Part Lot 7, Section 6, DP 111239	Local	I311
Merewether	Former police station	85 Llewellyn Street	Lot 101, DP 829724	Local	I312
Merewether	Blairgowrie (residence)	39 Lloyd Street	Lot 1, DP 514500	Local	I313
Merewether	Henderson Park	42 Lockyer Street	Lot 1, DP 1132741	Local	I315
Merewether	Henderson Park Community Hall	42 Lockyer Street	Lot 1, DP 1132741	Local	I314
Merewether	Macquarie Street Reservoir	65 Macquarie Street	Lot 10, DP 813829	Local	I316
Merewether	Townson Oval Pavilion—Mitchell Park	24 Mitchell Street	Lot 7022, DP 93962	Local	I318
Merewether	War Memorial— Mitchell Park	24 Mitchell Street	Lot 7022, DP 93962	Local	I317
Merewether	Merewether Baptist Church	75 Morgan Street	Lot 3, DP 153084	Local	I319
Merewether	Residence	26 Rowan Crescent	Lot 91, DP 521593	Local	I320
Merewether Heights	Bailey's Orchard	221 Scenic Drive	Lot 1, DP 197754; Lot 1, DP 73351; Lot 111, DP 776284	Local	I323
Merewether Heights	Fruit packing shed and residence	221 Scenic Drive	Lot 1, DP 197754	Local	I321
Merewether Heights	Glenrock Reserve	221 Scenic Drive	Lots 111 and 112, DP 776284; Lot 110, DP 571225; Lot 7, DP 520646; Lot 1, DP 733514; Lot 1, DP 197754	Local	I322
Minmi	Duckenfield Colliery Railway (relics)			Local	I324

Suburb	Item name	Address	Property description	Significance	Item no
Minmi	Duckenfield Railway No 1 Colliery branch lines			Local	I325
Minmi	Duckenfield Railway Nos 2, 3 and 4 Collieries branch lines			Local	I326
Minmi	St Andrew's Presbyterian Church	19 Church Street	Lot 1, DP 577710	Local	I327
Minmi	Former police station and courthouse	40 Church Street	Lot 1, DP 730659	Local	I328
Minmi	Stone ford	33 Lenaghans Drive	Lot 1, DP 1007615	Local	I329
Minmi	Winston Court (residence)	142 Lenaghans Drive	Lots 11 and 12, DP 1127655	Local	I330
Minmi	Former railway cuttings	East of McInnes Street	Part Lot 71, DP 1065169; Lot 123, DP 1050678	Local	I331
Minmi	Minmi to Hexham Railway	Minmi to Hexham		Local	I332
Minmi	Duckenfield No 2 Colliery air furnace shaft	25 Minmi Road	Lot 123, DP 1050678	Local	I333
Minmi	Cemetery	27 Minmi Road	Lot 4, DP 1044574	Local	I334
Minmi	Minmi reservoir site	15 Reservoir Road	Lot 147, DP 840897	Local	I335
Minmi	Former reservoir residence	17 Reservoir Road	Lot 21, DP 793953	Local	I336
Minmi	Dairy cool rooms— John Brown's Model Farm	29 Woodford Street	Lot 148, DP 840897	Local	I339
Minmi	Former railway cuttings—John Brown's Model Farm	29 Woodford Street	Lot 148, DP 840897	Local	I340
Minmi	John Brown's Model Farm	29 Woodford Street	Lot 148, DP 840897	Local	I337
Minmi	Remains of railway siding—John Brown's Model Farm		Lot 148, DP 840897	Local	I338
Minmi	Minmi Public School (foundation stones and bell)		Lot 1, DP 782483; Lot 15, Section A, DP 30399	Local	I341
Minmi	Minmi Coal Carriage	56 Woodford Street	Lot 1, DP 782483; Lot 15, Section A, DP 30399	Local	I342
Minmi	Former Post Office	129 Woodford Street	Lot 1, DP 446269	Local	I343
Minmi	Minmi Hotel	156 Woodford Street	Lot 2, DP 851653	Local	I344
Minmi	Former Minmi Public School and residence	196 Woodford Street	Lots 11 and 12, DP 596179	Local	I345
Minmi	Minmi Train Carriage	300 Woodford Street	Part Lot 71, DP 1065169	Local	I346
New Lambton	Former Savoy Theatre	14–16, 18A and 18B Alma Road	Lot 1266, DP 755247	Local	I347
New Lambton	Newbold House		Lots 3 and 4, DP 17908	Local	I348
New Lambton	New Lambton Scout Hall	4 Fleet Street	Lot 6, DP 20700; Lot 10, DP 14496	Local	I349
New Lambton	New Lambton Substation	34A Portland Place	Lot 310, DP 713570	Local	I350
New Lambton	Orielton (residence)	41 Queens Road	Lot C, DP 315885	Local	I351
New Lambton	The Grange (residence)	59 Queens Road	Lot 2, DP 547000	Local	I352

Suburb	Item name	Address	Property description	Significance	Item no
New Lambton	New Lambton Public School	66 Regent Street	Lot 1, DP 122486; Lot 1, DP 122485; Lots 1215, 1216, 1218 and Part Lot 1220, DP 755247	Local	I353
New Lambton	St Therese's Primary School	39 Royal Street	Lots 67–69, DP 5401	Local	I354
New Lambton	Former police station and residence	23 Westcourt Road	Lot 1, DP 1062822	Local	I355
New Lambton Heights	Rankin Park Hospital	2 Lookout Road	Lot 132, DP 1053492	Local	I356
New Lambton Heights	Remnant garden— Croudace House	2, 14 and 20 Lookout Road	Lot 132, DP 1053492; SP 60845; Lot 2, DP 1080386	Local	I357
New Lambton Heights	Croudace House	20 Lookout Road	SP 60845	Local	I358
Newcastle	Northumberland County Council Building	20 Auckland Street	Lot A, DP 369052; Part Lot 1, DP 999494	Local	I359
Newcastle	Newcastle Post Office Annex	5 Bolton Street	Lot 1, DP 430746	Local	I360
Newcastle	Commercial building	6 Bolton Street	Lot 1, DP 1022156	Local	I361
Newcastle	NZ Insurance building	12 Bolton Street	SP 51662	Local	I362
Newcastle	Union Trustee building	18 Bolton Street	Lot 42, DP 542509	Local	I363
Newcastle	Former Eldon Chambers	26 Bolton Street	Lot 3, DP 1076583	Local	I364
Newcastle	Newcastle Herald Building	28 Bolton Street	Lot 1, DP 1036640	Local	I365
Newcastle	The Bowery	37 Bolton Street	Lot 1, DP 743148	Local	I366
Newcastle	Court Chambers	40 Bolton Street	Lot 71, DP 758769	Local	I367
Newcastle	Steels Garage (former Olympic Hall)	47 Bolton Street	SP 77384	Local	I368
Newcastle	Former David Cohen & Co Warehouse	50 Bolton Street	Lot 1, DP 601267	State	I369
Newcastle	Toll Cottage (former Rose Cottage)	51 Bolton Street	Lot 394, DP 747410	Local	I370
Newcastle	Former Newcastle East Public School	58 Bolton Street	Lot 1, DP 709455	Local	I371
Newcastle	Customs House	1 Bond Street	Lot 1, DP 533984	State	I372
Newcastle	Stanton Catchlove Bond Store (Earp Gillam Bond Store Precinct)	11 Bond Street	Lot 1, DP 619238	Local	I373
Newcastle	Macquarie House	8 Church Street	Lot 10, DP 24188	State	I374
Newcastle	Courthouse	9 Church Street	Part Lot 7002, DP 1077042	State	I375
Newcastle	Buchanan Terrace and footpath	10 Church Street	Lot 9, DP 24188	State	I376
Newcastle	Buchanan Terrace and footpath	12 Church Street	Lot 8, DP 24188	State	I377
Newcastle	Buchanan Terrace and footpath	14 Church Street	Lot 7, DP 24188	State	I378
Newcastle	Buchanan Terrace and footpath	16 Church Street	Lot 6, DP 24188	State	I379
Newcastle	Buchanan Terrace and footpath	18 Church Street	Lot 5, DP 24188	State	I380

Suburb	Item name	Address	Property description	Significance	Item no
Newcastle	Buchanan Terrace and footpath	20 Church Street	Lot 4, DP 24188	State	I381
Newcastle	Buchanan Terrace and footpath	22 Church Street	Lot 3, DP 24188	State	I382
Newcastle	Buchanan Terrace and footpath	24 Church Street	Lot 2, DP 24188	State	I383
Newcastle	Buchanan Terrace and footpath	26 Church Street	Lot 1, DP 24188	State	I384
Newcastle	Buchanan Terrace and footpath	28 Church Street	Lot B, DP 420090	State	I385
Newcastle	Buchanan Terrace and footpath	30 Church Street	Lot A, DP 420090	State	I386
Newcastle	Grand Hotel	32 Church Street	Lot 1, DP 343633	State	I387
Newcastle	Dwelling	46 Church Street	Lot A, DP 331216	Local	I388
Newcastle	No 1 Lee Wharf Building A	3C Honeysuckle Drive	Lot 6, DP 1137661	State nominated	I389
Newcastle	No 2 Lee Wharf Building C	13 Honeysuckle Drive	Lots 31 and 32, DP 1136586	State nominated	I390
Newcastle	T & G Mutual Life Assurance Building	45 Hunter Street	Lot 6, DP 75385	State	I391
Newcastle	Sun Building (facade only)	48–56 Hunter Street	Lot 4, DP 76454	Local	I392
Newcastle	AMP Building	55 Hunter Street	SP 53607	Local	I393
Newcastle	Former CBA Bank	67 Hunter Street	SP 65329	Local	I394
Newcastle	Former National Bank	68 Hunter Street	Lot 1, DP 66499	Local	I395
Newcastle	National Australia Bank	73 Hunter Street	Lot A, DP 60510	Local	I396
Newcastle	Former Department of Public Works Office	74 Hunter Street	Lot 3224, DP 729951	State nominated	1397
Newcastle	Former Emporium Building	87–101 Hunter Street	Lots 1 and 2, DP 152682; Lot 1, DP 202171; Lot 1, DP 799548; Lot 2, DP 583726; Lot 1, DP 999139	Local	I398
Newcastle	Former police station	90 Hunter Street	Lot 3223, DP 729951	State nominated	I399
Newcastle	Post Office and War Memorial Statue	96–100 Hunter Street	Lot 103, DP 758769	State	I400
Newcastle	ANZ Bank	102 Hunter Street	Lot 1, DP 131741	Local	I401
Newcastle	CML Building	108–112 Hunter Street	Lot 1, DP 331485	Local	I402
Newcastle	Municipal building	121 Hunter Street	Lot 31, DP 864001	Local	I403
Newcastle	Municipal building	122–132 Hunter Street	Lots A–F, DP 80153	Local	I404
Newcastle	Former Hotel Hunter	152–160 Hunter Street	Lot 2, DP 600274	Local	I405
Newcastle	Municipal building	164–170 Hunter Street	Lot 1, DP 600274	Local	I406
Newcastle	David Jones (commercial building)	169–185 Hunter Street	Lot 1, DP 749729	Local	I407
Newcastle	Former AA Dangar Building	176 Hunter Street	Lot 1, DP 110615	Local	I408
Newcastle	Former School of Arts	182 Hunter Street	Lot 212, DP 660080	Local	I409
Newcastle	Crown & Anchor Hotel	189 Hunter Street	Lot 1, DP 79759	Local	I410

Suburb	Item name	Address	Property description	Significance	Item no
Newcastle	Former Johns Building	200–212 Hunter Street	SP 77846	Local	I411
Newcastle	Former Commonwealth Bank	220 Hunter Street	Lot 1, DP 78033	Local	I412
Newcastle	Former ANZ Bank	227 Hunter Street	Lot 1, DP 770692	Local	I413
Newcastle	Lucky Country Hotel	237 Hunter Street	Lots 1 and 2, DP 331728	Local	I414
Newcastle	Remains of AA Co., bridge and fence	280 Hunter Street	Lot 1001, DP 1095836	Local	I415
Newcastle	Former tramway substation	342 Hunter Street	SP 21188	Local	I416
Newcastle	Former Frederick Ash Building	357 Hunter Street	Lot 2, DP 1010675	State	I417
Newcastle	Civic Theatre	373 Hunter Street	Part Lot 1, DP 225689	State nominated	I418
Newcastle	Former Emporium Building	517–525 Hunter Street	Lots 800 and 801, DP 562199; Lot 1, DP 175318; Lot 1, DP 979900; Lot 1, DP 175320	Local	I419
Newcastle	Former police station	558 Hunter Street	Lot 3195, DP 705450	Local	I420
Newcastle	Wheeler House	8 King Street	SP 65842	Local	I421
Newcastle	Dr Richard Harris' Residence	81 King Street	Lot 1, DP 63392	Local	I422
Newcastle	Former Lyrique Theatre	98 King Street (Wolfe Street)	Lot 500, DP 879162	Local	I423
Newcastle	Former Volunteer Fire Station	115 King Street	Lot 1, DP 742814	Local	I424
Newcastle	Ireland Bond Store	123 King Street	Lot 1, DP 64187	Local	I425
Newcastle	Central Hall	141 King Street	Lot 1, DP 995712	Local	I426
Newcastle	Former Wool Exchange	149 King Street	Lot 10, DP 64384	Local	I427
Newcastle	Albert Terraces	164–176 King Street and 3–5 Crown Street	Lots 1–5, DP 263453	Local	I428
Newcastle	The Moorings (residential units)	199 King Street	SP 2831	Local	I429
Newcastle	Civic Park	201 King Street	Lot 300, DP 604071; Lot 91, DP 521033	Local	I430
Newcastle	Church Walk Park	203 King Street	Lot 27, DP 150538	Local	I431
Newcastle	TPI House (former Mackie's Warehouse)	231 King Street	Lot B, DP 502464	Local	I432
Newcastle	City Hall and lamp posts	290 King Street	Part Lot 1, DP 225689	State nominated	I433
Newcastle	Christie Place (including fountain)	292 King Street	Part Lot 1, DP 225689	Local	I434
Newcastle	Nesca House	300 King Street	Lot 2, DP 225689	State	I435
Newcastle	City Arcade and former Corporation Baths	11 Newcomen Street	Lot 1, DP 128998	Local	I436
Newcastle	The Newcastle Club	40 Newcomen Street	Lots 1 and 2, DP 997519	State nominated	I437
Newcastle	Claremont (former residence)	40 Newcomen Street	Lot 2, DP 997519	State nominated	I438
Newcastle	Sunnyside (residence)	44 Newcomen Street	Lot 41, DP 1060945	Local	I439
Newcastle	Terrace House	49 Newcomen Street	Lot 61, DP 569796	Local	I440
Newcastle	Newcomen House (residence)	51 Newcomen Street	Lot 1, DP 794738	Local	I441

Suburb	Item name	Address	Property description	Significance	Item no
Newcastle	Newcastle Hospital North Wing	21 Pacific Street and 2 Ocean Street	SP 71894	Local	I442
Newcastle	Former Nurses Home	30 Pacific Street	Lot 100, DP 883220	Local	I443
Newcastle	Former Victoria Theatre	8–10 Perkins Street	Lot 1, DP 1100172	State	I444
Newcastle	Former Primitive Methodist Manse	29 Perkins Street	Lot 1, DP 321540	Local	I445
Newcastle	Miss Chippendale's School Room	45 Perkins Street	Lot 1, DP 1034041	Local	I446
Newcastle	House	49 Perkins Street	Lot 1, DP 854928	Local	I447
Newcastle	Former Newcastle East Police Station	63 Scott Street	Lot 7307, DP 1144466	Local	I448
Newcastle	Former superintendent's residence	88 Scott Street	Lot 3211, DP 722246	State	I449
Newcastle	Former Coutts Sailor Home	88 Scott Street (facing Bond Street)	Lot 3211, DP 722246	State	I450
Newcastle	Great Northern Hotel	89 Scott Street	Lot 100, DP 834251	State	I451
Newcastle	Former residence	90 Scott Street	Lot 1, DP 123946	Local	I452
Newcastle	Former station master's residence	92 Scott Street	Part Lot 2, DP 706760	State	I453
Newcastle	Former railway pay office	92 Scott Street (facing Bond Street)	Part Lot 2, DP 706760	State	I454
Newcastle	Newcastle Railway Station	110 Scott Street	Lot 22, DP 1009735	State	I455
Newcastle	Centennial Hotel	127 Scott Street and 114 Hunter Street	SP 80248; Lot 1, DP 745997	Local	I456
Newcastle	Air Force Club (Wood Chambers)	129 Scott Street	Lot 100, DP 1036238	Local	I457
Newcastle	Rundles Buildings (former R Hall & Sons buildings)	161 Scott Street	SP 57218	Local	I458
Newcastle	Former Beberfaulds Warehouse	175 Scott Street	SP 35541; SP 37388	Local	I459
Newcastle	Shepherds Hill Defence Group Military Installations, including residence, observation post and gun placement	41 The Terrace	Lot 3116, DP 755247	State	I460
Newcastle	Howard Smith Chambers	14 Watt Street	SP 16024	Local	I461
Newcastle	Union Steamship Building	31–33 Watt Street	SP 34152	Local	I462
Newcastle	Manufacturers House	35-37 Watt Street	Lot 1, DP 342578	State	I463
Newcastle	St Phillip's Church	48 Watt Street	Lot 38, DP 1142311	Local	I464
Newcastle	Terrace	50 Watt Street	Lot 12, DP 24188	State	I465
Newcastle	Terrace	52 Watt Street	Lot 13, DP 24188	State	I466
Newcastle	Terrace	54 Watt Street	Lot 14, DP 24188	State	I467
Newcastle	United Services Club	55 Watt Street	Lot 2, DP 609103	Local	I468
Newcastle	Terrace	56 Watt Street	Lot 15, DP 24188	State	I469
Newcastle	Terrace	58 Watt Street	Lot 16, DP 24188	State	I470
Newcastle	Terrace	60 Watt Street	Lot 17, DP 24188	State	I471
Newcastle	Terrace	62 Watt Street	Lot 18, DP 24188	State	I472

Suburb	Item name	Address	Property description	Significance	Item no
Newcastle	Former barracks	72 Watt Street	Lot 1, DP 1069317	State	I474
Newcastle	Former military hospital	72 Watt Street	Lot 1, DP 1069317	State	I473
Newcastle	Fletcher Monument	75 Watt Street	Lot 7059, DP 1116454	Local	I475
Newcastle	Argyle House	311 Wharf Road	Lot 190, DP 541370	State	I476
Newcastle	Retaining walls with sandstone steps	Wolfe Street and King Street		Local	I477
Newcastle	Segenhoe (residential units)	50 Wolfe Street	SP 19837	Local	I478
Newcastle	Civic Railway Workshops Group	5 Workshop Way, 1 Wright Lane, 6 Workshop Way and 2–4 Merewether Street	Lot 511, DP 1030264; Lot 5, DP 883474; Lot 3, DP 1111305	State	I479
Newcastle East	Fort Scratchely group (buildings and underground forts— Coal River Precinct)	31 Nobbys Road	Lots 1, 2, 4 and 5, DP 407886	State	I480
Newcastle East	Nobbys Beach Pavilion (Coal River Precinct)	35 Nobbys Road	Lot 7005 and Part Lot 7006, DP 1057119	State	I481
Newcastle East	Boatmans Terrace Group (residences)	36–66 Nobbys Road	Lot 1, DP 617504	Local	I482
Newcastle East	The Cowrie Hole (rock platform)	Off Shortland Esplanade	Part Lot 7061, DP 1118737; Part Lot 7060, DP 1118739	Local	I483
Newcastle East	Coal Memorial	Parnell Place	Part N 137-844R	Local	I485
Newcastle East	Column from original courthouse	Parnell Place	Lot 137, DP 1158165	Local	I484
Newcastle East	The Retreat (residence)	31 Parnell Place	Lot 4, DP 4296	Local	I486
Newcastle East	The Carlton (residential units)	19 Scott Street	SP 39163	Local	I487
Newcastle East	Soldiers Baths (Coal River Precinct)	Shortland Esplanade	Lot 7060, DP 1118739	State	I488
Newcastle East	Ocean Baths	30 Shortland Esplanade	Lot 7061, DP 1118737	Local	I489
Newcastle East	Stevenson Place Precinct (terraces)	1–55 Stevenson Place	Lots 1–4, DP 13965; Lot 6, Section 1, DP 1207; Lots 51 and 52, DP 615835; Lots 1–4, 6 and 7, DP 9665; Lot 1, DP 939241; Lots 10–12, DP 1140051; Lot 7, DP 666915; Lot 20, DP 740624; Lot 1, DP 908106; Lot 1, DP 908116; Lots 1–8, DP 9520	Local	I490
Newcastle East	Former John Bull Warehouse	28 Stevenson Place	SP 48754	Local	I491
Newcastle East	Former Earp Gillam Bond Store (Earp Gillam Bond Store Precinct)	16 Telford Street	SP 44807	State	I492
Newcastle East	Tyrrell House (facade only)	49 Telford Street	SP 20749	Local	I493
Newcastle West	Former City Bank	553–557 Hunter Street	Lot 1, DP 1101230	Local	I494

Suburb	Item name	Address	Property description	Significance	Item no
Newcastle West	Former CBC Bank	559 Hunter Street	SP 76614	Local	I495
Newcastle West	Newcastle Technical College	590–608 Hunter Street	Lots 1 and 2, DP 852552	Local	I496
Newcastle West	Hunter Water Board Building	599 Hunter Street	Lot 1, DP 595677	Local	I497
Newcastle West	Theatre Royale	669 Hunter Street	Lot 111, DP 75158	State nominated	I498
Newcastle West	Bellevue Hotel	738 Hunter Street	Lot 101, DP 1096718	Local	I499
Newcastle West	Bank Corner (former Bank of NSW)	744 Hunter Street	Lot 1, DP 75008; Lot 1, DP 196241	Local	I500
Newcastle West	Former Castlemaine Brewery	787 Hunter Street	Lot 21, DP 774313	State	I501
Newcastle West	Cambridge Hotel	791 Hunter Street	Lot 47, DP 95273	Local	I502
Newcastle West	St Joseph's Convent and Sacred Heart Church and School	841 Hunter Street	Lot 2, DP 787816; Lot 1, DP 129569; Lot 38, DP 95306; Lot 39, DP 1095545; Lot 841, DP 1095203	Local	I503
Newcastle West	Former Newcastle Co- operative Store	854 Hunter Street	Lot 1, DP 82517	Local	I504
Newcastle West	Dairy Farmers Building	924 Hunter Street	Lot 2, DP 445736	Local	I505
Newcastle West	Miss Porter's Residence	434 King Street	Lot 441, DP 998073	State	I506
Newcastle West	Former Gasworks office	461 King Street	Lot 1, DP 797175	Local	I507
Newcastle West	Army Drill Hall	498 King Street	Lot 1, DP 222839	Local	I508
Newcastle West	Birdwood Park	502 King Street		Local	I509
Newcastle West	Hamilton College of TAFE	91 Parry Street	Lot 1, DP 584429	Local	I510
North Lambton	Residence	288 Newcastle Road	Lot 181, DP 561160	Local	I511
North Lambton	Residence	298 Newcastle Road	Lot 101, DP 587293	Local	I512
North Lambton	Former Reservoir Hotel	330 Newcastle Road	Lot 28, Section B, DP 1700	Local	I513
North Lambton	Former Red Lion Hotel	414 Newcastle Road	Lot 2, DP 405066	Local	I514
North Lambton	Quarrymans cottage	15 Percy Street	Lot 15, Section C, DP 96	Local	I515
Sandgate	Railway Spur— Sandgate Cemetery	108 Maitland Road		Local	I517
Sandgate	Sandgate Cemetery	108 Maitland Road	Lot 7074, DP 1105147; Part Lot 2951, DP 755247	Local	I516
Sandgate	Office—Sandgate Cemetery	116 Maitland Road	Lot 2913, DP 755247	Local	I518
Sandgate	2HD Studio	173 Maitland Road	Part Lots 36 and 37, DP 37259; Lot 1, DP 783568; Lot 1, DP 997590	Local	I519
Shortland	Uniting Church	272 Sandgate Road	Lot 100, DP 705646	Local	I520
Stockton	St Paul's Anglican Church Group	2 Church Street	Lot 1, DP 1119905	Local	I521
Stockton	Stockton Public School	10 Clyde Street	Lots 10 and 11, Section 22, DP 758929; Lot 101, DP 753191; Lot 110, DP 821006	Local	1522
Stockton	Mine Disaster Memorial	Corner Clyde and Mitchell Streets	Lot 7301, DP 1146370	Local	I523

Suburb	Item name	Address	Property description	Significance	Item no
Stockton	Former Sister Ogden's Hospital	29 Crown Street	Lots 14 and 15, Section A, DP 6865	Local	I524
Stockton	Stockton horse trough	Douglas Street		Local	I525
Stockton	St Peter in Chains Hall	1–5 Dunbar Street	Lot 22, DP 1097050; Lots 19–21, Section B, DP 6865	Local	I526
Stockton	St Peter in Chains Presbytery	7 Dunbar Street	Lot 1, DP 840256	Local	I527
Stockton	Boat Harbour (place)	Fullerton Street		Local	I528
Stockton	The Laurels (residence)	48 Fullerton Street	Lot 1, DP 731739	Local	I529
Stockton	Former Callen Residence	118 Fullerton Street	Lot A, DP 314946	Local	I530
Stockton	Boatrowers Hotel	130A Fullerton Street	Lot 6, Section 10, DP 758929	Local	I531
Stockton	Stockton Centre	342 Fullerton Road	Lot 430, DP 835921	Local	I532
Stockton	Stockton Fire Station	36 Hereford Street	Lot 15, Section 12, DP 753191	Local	I533
Stockton	St Giles' Presbyterian Church	91 Hereford Street	Lot 1, DP 1000364	Local	I534
Stockton	Former St Paul's Rectory	32 Maitland Street	Lot 1, DP 343745	Local	I535
Stockton	General Washington Hotel	1 Mitchell Street	Lot 1, DP 82959; Lots 58 and 59, DP 753191	Local	I536
Stockton	Former Savoy Picture Theatre	68 Mitchell Street	Lot 51, DP 617372	Local	I537
Stockton	Beach Cafe	115 Mitchell Street	Lot 1, DP 949659	Local	I538
Stockton	Residence	121–123 Mitchell Street	Lot 7, Section 23, DP 758929	Local	I539
Stockton	The John Slade Memorial Pavilion	124 Mitchell Street	Lot 7301, DP 1146370	Local	I540
Stockton	Former Sister Brown's residence	139 Mitchell Street	Lot 1, DP 323545	Local	I541
Stockton	Ocean View Flats	179 Mitchell Street	SP 77256	Local	I542
Stockton	War Memorial	226 Mitchell Street		Local	I543
Stockton	Former police station and residence	1A Newcastle Street	Part Lot 4, DP 213040	Local	I544
Stockton	Residence	1 Queen Street	Lot 1, DP 799919	Local	I545
Tarro	Tarro Substation	4A Anderson Drive	Lot 1, DP 611518	Local	I546
Tarro	Our Lady of Lourdes Church	42 Anderson Drive	Lot 42, DP 1096998	Local	I547
Tarro	Residence	29 Eastern Avenue	Lot 100, DP 849413	Local	I548
Tarro	Tarro Community Hall	2A Northern Avenue	Lot 3, Section F, DP 13126	Local	I549
Tarro	Pumping station	3 Woodberry Road	Lot 2, DP 595526	Local	I550
Tarro	Substation	3 Woodberry Road	Lot 2, DP 595526	Local	I551
The Hill	Shalamah (residence)	4 Barker Street	Lots 1 and 2, DP 195186	Local	I552
The Hill	Jesmond House (residence)	10 Barker street	Lots A and B, DP 153708	Local	I553
The Hill	Captain Allan's House	19 Barker Street	Lot 343, DP 54152	Local	I554
The Hill	St Ronans (residence)	18 Bingle Street	Lot B, DP 420523	State nominated	I555
The Hill	Beacon Tower (landmark)	Corner Brown and Tyrrell Streets		Local	I607

Suburb	Item name	Address	Property description	Significance	Item no
The Hill	Bishopscourt (residence)	34 Brown Street	Lot 102, DP 1020129	Local	I556
The Hill	Newcastle East Public School	48 Brown Street	Lots 1–3, DP 794850	Local	I557
The Hill	Newcastle Hill Reservoir	51 Brown Street	Lots 346 and 347, DP 758769; Lots 1–5, DP 1141417	Local	I558
The Hill	Marlborough House	49 Church Street	Lot 1, DP 819070	Local	I559
The Hill	Woodlands (residence)	51 Church Street	Lot 11, DP 634172	State	I560
The Hill	Gate and stairs	52 Church Street	Lot 1, DP 594939	Local	I561
The Hill	Christ Church Cathedral	52A Church Street	Lot 3, DP 36886	State	I562
The Hill	Lance Villa Group terrace house	66 Church Street	Lot 61, DP 585966	Local	I563
The Hill	Lance Villa Group terrace house	68 Church Street	Lot 62, DP 585966	Local	I564
The Hill	Lance Villa Group terrace house	70 Church Street	Part Lot 161, DP 54152	Local	I565
The Hill	Lance Villa Group terrace house	72 Church Street	Lot 1, DP 770143	Local	I566
The Hill	Lance Villa Group terrace house	74 Church Street	Lot 1611, DP 996843	Local	I567
The Hill	Lance Villa Group terrace house	76 Church Street	Lot 1, DP 852881	Local	I568
The Hill	Lance Villa Group terrace house	78 Church Street	Lot 1620, DP 817037	Local	I569
The Hill	Minumbah (residence)	88 Church Street	Lot 1, DP 743943	Local	I570
The Hill	Cliff Towers (residential units)	124 Church Street	SP 1533	Local	I571
The Hill	The Boltons (attached residence)	1 off Church Street	Lot 4, DP 37425	Local	I572
The Hill	The Boltons (attached residence)	2 off Church Street	Lot 5, DP 37425	Local	I573
The Hill	The Boltons (attached residence)	3 off Church Street	Lot 6, DP 37425	Local	I574
The Hill	The Boltons (attached residence)	4 off Church Street	Lot 7, DP 37425	Local	I575
The Hill	Berkeley House Building—Newcastle Grammar School	60 Newcomen Street	Lot 1, DP 198891	Local	I577
The Hill	Christ Church Parish Hall	60 Newcomen Street	Lot 1, DP 198891	State	I576
The Hill	Merrick House Building—Newcastle Grammar School	60 Newcomen Street	Lot 1, DP 198891	Local	I578
The Hill	King Edward Park Group (Bogey Hole Public Baths)	1A Ordnance Street	Crown Reserve 56146	State	I579
The Hill	King Edward Park Group (includes public reserve, drinking fountain and rotunda)	3 Ordnance Street	Lot 7004, DP 1077043	State nominated	1 1580
The Hill	Obelisk	5A Ordnance Street	Lot 1238, DP 1096744	Local	I581

Suburb	Item name	Address	Property description	Significance	Item no
The Hill	St Mary's Star of the Sea Church	54 Perkins Street	Lot 111, DP 1130095	Local	I582
The Hill	Residence	56 Perkins Street	Lot 1042, DP 1109062	Local	I583
The Hill	House	58 Perkins Street	Lot 1, DP 996157	Local	I584
The Hill	Terrace	60 Perkins Street	Lot 1, DP 712325	Local	I585
The Hill	Terrace	62 Perkins Street	Lot 1, DP 731703	Local	I586
The Hill	Terrace	64 Perkins Street	Lot 1, DP 783710	Local	I587
The Hill	Three storey house (known as Corlette's Cottage)	2 The Terrace	Lot 1, DP 198906	Local	I588
The Hill	Terrace (Pacific House)	4 The Terrace	Lot 4, DP 1095505	Local	I589
The Hill	House	6 The Terrace	Lot 6, DP 1079886	Local	I590
The Hill	Terrace	8 The Terrace	Lot 1, DP 1044379	Local	I591
The Hill	Terrace	10 The Terrace	Lot 13, DP 1088287	Local	I592
The Hill	Terrace	12 The Terrace	Lots 1 and 2, DP 193906	Local	I593
The Hill	Terrace	14 The Terrace	Lot 1, DP 136805	Local	I594
The Hill	Terrace	16 The Terrace	Lot 11, DP 1110834	Local	I595
The Hill	Terrace	20 The Terrace	Lots 5 and 6, DP 732782	Local	I596
The Hill	Terrace	22 The Terrace	Lot 1, DP 986473	Local	I597
The Hill	Terrace	24 The Terrace	Lot 1, DP 198415	Local	I598
The Hill	Terrace	26 The Terrace	Lot 8, DP 742527	Local	I599
The Hill	Terrace	28 The Terrace	Lot 7, DP 1107778	Local	I600
The Hill	Terrace	30 The Terrace	Lot 1, DP 198361	Local	I601
The Hill	Terrace	32 The Terrace	Lot 100, DP 809379	Local	I602
The Hill	Terrace	38 The Terrace	Lot 1, DP 112366	Local	I603
The Hill	Terrace (Hill House)	40 The Terrace	Lot 1, DP 735348	Local	I604
The Hill	Hillside (residence)	24 Tyrrell Street	Lot 1, DP 197834	Local	I605
The Hill	Former stables	8/60 Tyrrell Street	Lot 53, SP 69660	Local	I606
The Hill	Newcastle Synagogue	122 Tyrrell Street	Lot 150, DP 582406	Local	I608
The Junction	Brien Street Terraces	6–14 Brien Street	Lot 1, DP 741600; Lot 1, DP 799556; Lot 1, DP 996600; Lot 1, DP 743276; Lot 1, DP 798066	Local	I609
The Junction	Farquhar Street Terraces	3–9 Farquhar Street	Lot 9, DP 1081636; Lot 39, DP 1120470; Lot 1, DP 112625; Lot 1, DP 797573	Local	I610
The Junction	Residence	26 Farquhar Street	Lot 80, DP 95001	Local	I611
The Junction	Former Primitive Methodist Parsonage	28 Farquhar Street	Lot 81, DP 95001	Local	I612
The Junction	War Memorial	Corner Glebe Road and Kenrick Street		Local	I613
The Junction	Rowland Park War Memorial	Corner Glebe Road and Railway Street		Local	I614
The Junction	Rowland Park	77A Glebe Road		Local	I615
The Junction	Rowland Park Fountain	77A Glebe Road		Local	I616
The Junction	St Joseph's Convent and School Group (incorporating St Thomas More Centre)	34 Kenrick Street	Lot 38, DP 1097839; Lot 430, DP 1098594; Lot 143, DP 1097281; Lots 144 and 145, DP 1097215; Lots 451 and 452, DP 1097394; Lots 457 and 458, DP 1097437;	Local	I617

Suburb	Item name	Address	Property description	Significance	Item no
			Lot 244, DP 1097318; Lot 4, DP 1097492; Lot 3, DP 1097493; Lots 10–14, DP 1097629; Lot 2808, DP 1097822; Lots 391 and 392, DP 10978		
The Junction	The Junction Primary School	16 Watkins Street	Lots 1–8, DP 795234; Lot 1, DP 592431; Lot 1, DP 159535; Lot 1, DP 164214	Local	I618
Tighes Hill	Tighes Hill School of Arts	15 Elizabeth Street	Lot 12, Section E, DP 230	Local	I619
Tighes Hill	Tighes Hill Public School	33 Elizabeth Street	Lots 7–14, Section F, DP 61; Lot 1, DP 795035	Local	I620
Tighes Hill	Former police lock-up	66 Elizabeth Street	Lots 4 and 5, Section C, DP 454	Local	I621
Tighes Hill	Styx Creek Bridge	Maitland Road		Local	I622
Tighes Hill	Royal Oak Hotel	207 Maitland Road	Lot 125, DP 1071039	Local	I623
Tighes Hill	Tighes Hill TAFE College	266 Maitland Road	Part Lot 100, DP 1004331	Local	I624
Tighes Hill	Immaculate Heart of Mary Church	16 Tighes Terrace	Lot 2, DP 578946	Local	I625
Tighes Hill	Convent of Mercy	38 Union Street	Lots 29 and 30, DP 32507	Local	I626
Wallsend	Federal Park	2 Boscawen Street	Lot 7010, DP 1053001	Local	I627
Wallsend	RM Evans Funeral Chapel	5 Bunn Street	Lot 1, DP 779152	Local	I628
Wallsend	Clarens House	4 Campbell Street	Lot 1, DP 795472	Local	I629
Wallsend	Clarke Street Cottages	32–34 Clarke Street	Lot 1, DP 799569; Lot 9, Section E, DP 977871	Local	I630
Wallsend	Former School of Arts (Fellowship House)	69 Cowper Street	Lot 1, DP 709819	Local	I631
Wallsend	Railway goods shed	76 Cowper Street	Part Lot 27, DP 598215	State	I632
Wallsend	Terminus Hotel	77 Cowper Street	Lot 1, DP 75085	Local	I633
Wallsend	Stables	81 Cowper Street	Lot 30, DP 625168	Local	I634
Wallsend	Colliery Inn	87 Cowper Street	Lot 1, DP 76381	Local	I635
Wallsend	Wallsend Fire Station	27 Devon Street	Lot 1, DP 78016	Local	I636
Wallsend	Wallsend Precinct— Courthouse	18 Harris Street	Part Lot 1, DP 199628	Local	I637
Wallsend	Former Grapes Inn	20 Kemp Street	Lot 52, DP 529189	Local	I638
Wallsend	Wallsend Park	47 Lake Road	Part Lot 1, DP 724075	Local	I639
Wallsend	Woodlands House	100 Lake Road	Lot 1, DP 337878	Local	I640
Wallsend	Wallsend Hospital Median Garden	Longworth Avenue		Local	I641
Wallsend	Wallsend Drug and Alcohol Centre	10 Longworth Avenue	Lots C–F, DP 312480; Lot 1, DP 315099	Local	I642
Wallsend	Wallsend Hospital	10 Longworth Avenue	Lots C–F, DP 312480; Lot 1, DP 315099	Local	I643
Wallsend	Wallsend Masonic Hall	4 Metcalfe Street	Lot 1, DP 1037615	Local	I644
Wallsend	Newcastle Muslim Association (building)	6 Metcalfe Street	Lot 1, DP 795032	Local	I645
Wallsend	St Luke's Anglican Church	22 Metcalfe Street	Lot 1, DP 1098051	Local	I646

Suburb	Item name	Address	Property description	Significance	Item no
Wallsend	Wallsend Public School	67 Metcalfe Street	Lots 1–4, DP 122513; Lot 1, DP 122511; Lots 9 and 11–14, Section 15, DP 29; Lots 2 and 3, DP 529635; Lots 2 and 3, DP 533593	Local	I647
Wallsend	Racecourse Hotel	11 Minmi Road	Lot 1, DP 76498	Local	I648
Wallsend	Lemon Grove Hotel	112 Nelson Street	Lot 1, DP 87351	Local	I649
Wallsend	St Andrew's Presbyterian Church	144 Nelson Street	Lot 161, DP 1133536	Local	I650
Wallsend	Plattsburg Public School	2 Ranclaud Street	Lots 1 and 2, DP 794917	Local	I651
Wallsend	Wallsend General Cemetery	164 Sandgate Road	Lot 7305, DP 1141674	Local	I652
Wallsend	Wallsend Precinct—police station	12 Tyrrell Street	Lot 1, DP 1120792	Local	I653
Wallsend	Wallsend Precinct—post office	14 Tyrrell Street	Lots 1–4, DP 724548	Local	I654
Wallsend	Wallsend Precinct— public reserve (Wallsend Rotunda Park)	18 Tyrrell Street	Lot 56, DP 1138843; Lot 7303, DP 1144098	Local	I655
Wallsend	Whitton Street postal pillar box	Whitton Street		Local	I656
Waratah	Former Hanbury Public School Group	98 Georgetown Road	Lot 58A, DP 755247; Lot 32, DP 1041572	Local	I658
Waratah	Waratah Police Station	96 Georgetown Road	Lot 180, DP 755247	Local	I657
Waratah	Mereyulah (residence)	38 High Street	Lot B, DP 380948	Local	I659
Waratah	Carclew (residence)	25 Lambton Road	Lot 2, DP 339828	Local	I660
Waratah	Catholic Centre for Deaf Education	30 Lorna Street	Lot 41, DP 1077679	Local	I661
Waratah	Braeside (residence)	37 Lorna Street	Lot 31, DP 1080585	Local	I662
Waratah	Cottage	21 Platt Street	Lot 4, DP 731746	Local	I663
Waratah	Cottage	23 Platt Street	Lot 1, DP 136538	Local	I664
Waratah	Corpus Christi Catholic Church	45A Platt Street	Lot 30, DP 1114527	Local	I665
Waratah	Waratah School of Arts	12 Station Street	Lot 252, DP 755247	Local	I666
Waratah	Town Hall Hotel	29 Station Street	Lot 11, DP 735547	Local	I667
Waratah	Cottage	92 Station Street	Lot A, DP 155095	Local	I668
Waratah	Former Waratah Post Office	22 Turton Road	Lot 1, DP 773179	Local	I669
Waratah	Waratah Technology High School	26 Turton Road	Lots 2694, 2719 and 3179, DP 755247	Local	I670
Waratah	Former Western Suburbs Hospital	149 Turton Road	Lot 3, DP 852177	Local	I671
Waratah	Remnant plantings	149 Turton Road	Lot 3, DP 852177	Local	I672
Waratah	Waratah Park and Station street palms	2A Young Street	Lots 3189–3191, DP 44990	Local	I673
Wickham	Former Wickham Town Hall and Council Chambers	18A Albert Street	Lot 3175, DP 755247	Local	I674
Wickham	Hawkins Oval	22 Albert Street	Lot 152, DP 1148251; Lot 7313, DP 1145640	Local	I675

Suburb	Item name	Address	Property description	Significance	Item no
Wickham	Hawkins Oval Memorial	22 Albert Street	Lot 7313, DP 1145640	Local	I676
Wickham	Former police lock-up	25 Albert Street	Lot 12, DP 1005516	Local	I677
Wickham	Former New Zealand Loan Co Wool Store	33 Annie Street	Lot 3, DP 346352	Local	I678
Wickham	Dalgety Warehouse	49 Annie Street	Lot 2, DP 346352	Local	I679
Wickham	Elders Warehouse	57 Annie Street	Lot 1, DP 346352	Local	I680
Wickham	Residence	15 Charles Street	Lot 1, DP 195977	Local	I681
Wickham	R A Ritchie & Sons and Hudson Bros Engineering (former industrial site)	20 Greenway Street	SP 31620	Local	I682
Wickham	Wickham Railway Station	Hannell Street	Railway land	Local	I683
Wickham	Wickham Signal Box	Hannell Street	Railway land	Local	I684
Wickham	Wickham Public School	54 Hannell Street	Lot 1, DP 850430	Local	I685
Wickham	Former Infants School	64 Hannell Street	Lot 3203, DP 723289	Local	I686
Wickham	Albion Hotel	72 Hannell Street	Lot 1, DP 76135	Local	I687
Wickham	Stella Maris Seamans Mission	102 Hannell Street	Lot A, DP 386601	Local	I688
Wickham	The Salvation Army Men's Hostel	116–120 Hannell Street	Lot 1, DP 217399; Lot 1, DP 90935	Local	I689
Wickham	Former School of Arts	80 Honeysuckle Drive	Lot 1, DP 1009228	Local	I690
Wickham	Lass O'Gowrie Hotel	14 Railway Street	Lot 123, DP 1090081	Local	I691



Heritage Amendments

Appendix B - Removal of Items from Part 1 of the Heritage Schedule

Removal of Items from Part 1 of the Heritage Schedule:

- Map 1: Site Air Photo Map Islington RSL Memorial Hall_113 Albert St, Islington
- Map 2: Existing Heritage Map Islington RSL Memorial Hall_113 Albert St, Islington
- Map 3: Proposed Heritage Map Islington RSL Memorial Hall_113 Albert St, Islington
- Map 4: Site Air Photo Map Stallards Garage_152 Glebe Rd, Merewether
- Map 5: Existing Heritage Map Stallards Garage_152 Glebe Rd, Merewether
- Map 6: Proposed Heritage Map Stallards Garage_152 Glebe Rd, Merewether



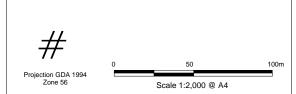
Site Air Photo Map

Cadastre

Cadastre base data 01/08/2007 © LPMA Addendum data 06/01/2016 © Newcastle City Council

Subject Site

Suburb boundary



Planning Proposal - 113 Albert Street, Islington - Site Air Photo Map





Existing Heritage Map

Heritage

Conservation Area - General

Item - General

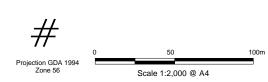
Item - Archaeological

Item - Landscape

Cadastre


Cadastre base data 01/08/2007 © LPMA Addendum data 06/01/2016 © Newcastle City Council

Subject Site



Planning Proposal - 113 Albert Street, Islington - Existing Heritage Map





Planning Proposal - 113 Albert Street, Islington -

Proposed Heritage Map





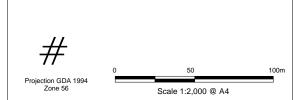
Site Air Photo Map

Cadastre

Cadastre base data 01/08/2007 © LPMA
Addendum data 06/01/2016 © Newcastle City Council

Subject Site

Suburb boundary



Planning Proposal - Stallards Garage - 152 Glebe Road, Merewether - Site Air Photo Map





Existing Heritage Map

Heritage

Conservation Area - General

Item - General

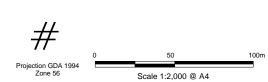
Item - Archaeological

Item - Landscape

Cadastre

Cadastre base data 01/08/2007 © LPMA
Addendum data 06/01/2016 © Newcastle City Council

Subject Site



Planning Proposal - Stallards Garage - 152 Glebe Road, Merewether - Existing Heritage Map





Proposed Heritage Map

Heritage

Conservation Area - General

Item - General

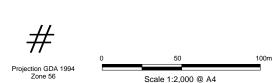
Item - Archaeological

Item - Landscape

Cadastre

Cadastre base data 01/08/2007 © LPMA
Addendum data 06/01/2016 © Newcastle City Council

Subject Site



Planning Proposal - Stallards Garage - 152 Glebe Road, Merewether - Proposed Heritage Map





Heritage Amendments

Appendix C - Amendment to Part 1 Item Listings

Amendment to Part 1 Item Listings:

- Map 1: Site Air Photo Map Former Military Hospital and Former Barracks
- Map 2: Existing Heritage Map Former Military Hospital and Former Barracks
- Map 3: Proposed Heritage Map Former Military Hospital and Former Barracks
- Map 4: Site Air Photo Map Stella Maris Seamans Mission_96 Hannell St, Wickham
- Map 5: Existing Heritage Map Stella Maris Seamans Mission_96 Hannell St, Wickham
- Map 6: Proposed Heritage Map Stella Maris Seamans Mission_96 Hannell St, Wickham



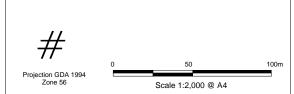
Site Air Photo Map

Cadastre

Cadastre base data 01/08/2007 © LPMA Addendum data 06/01/2016 © Newcastle City Council


Subject Site

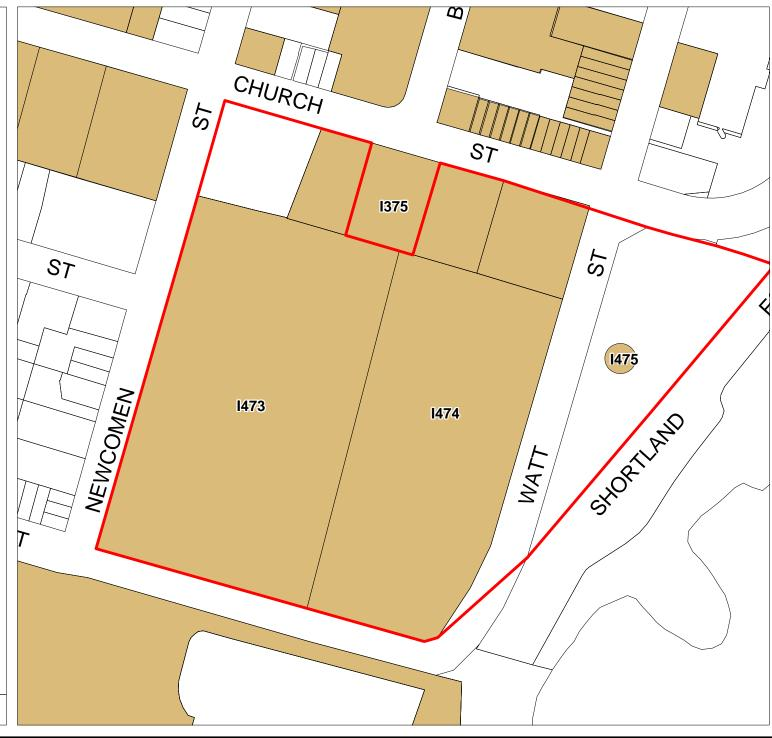
Suburb boundary

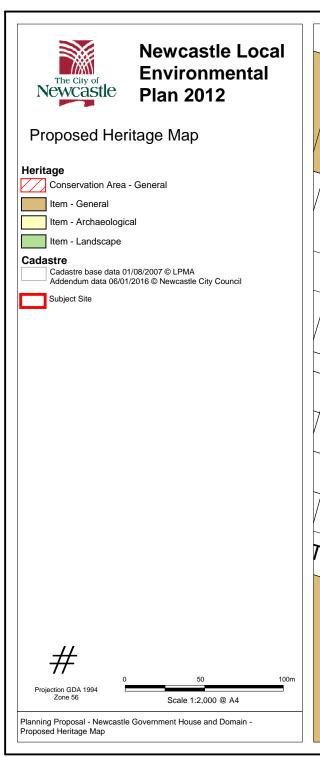


Planning Proposal - Newcastle Government House and Domain - Site Air Photo Map













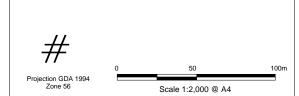
Site Air Photo Map

Cadastre


Cadastre base data 01/08/2007 © LPMA Addendum data 06/01/2016 © Newcastle City Council

Subject Site

Suburb boundary



Planning Proposal - Mission to Seafarer's - 96 Hannell Street, Wickham - Site Air Photo Map





Existing Heritage Map

Heritage

Conservation Area - General

Item - General

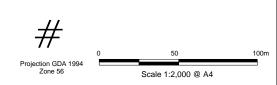
Item - Archaeological

Item - Landscape

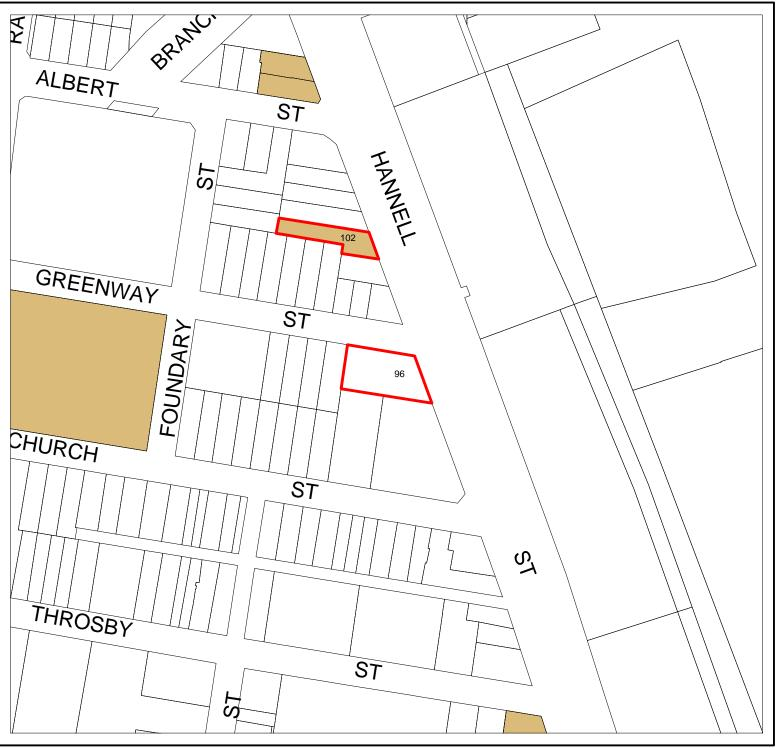
Cadastre

Cadastre base data 01/08/2007 © LPMA
Addendum data 06/01/2016 © Newcastle City Council

Subject Site



Planning Proposal - Mission to Seafarer's - 96 Hannell Street, Wickham - Existing Heritage Map





Proposed Heritage Map

Heritage

Conservation Area - General

Item - General

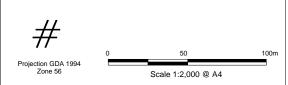
Item - Archaeological

Item - Landscape

Cadastre

Cadastre base data 01/08/2007 © LPMA
Addendum data 06/01/2016 © Newcastle City Council

Subject Site



Planning Proposal - Mission to Seafarer's - 96 Hannell Street, Wickham - Proposed Heritage Map





Heritage Amendments

Appendix D - Additional Part 1 Heritage Items

Additional Part 1 Heritage Items:

- Map 1: Site Air Photo Map Residence_rear of property, 33 Westcourt Rd New Lambton
- Map 2: Existing Heritage Map Residence_rear of property, 33 Westcourt Rd New Lambton
- Map 3: Proposed Heritage Map Residence_rear of property, 33 Westcourt Rd New Lambton
- Map 4: Site Air Photo Map Residence, 39 Westcourt Rd New Lambton
- Map 5: Existing Heritage Map Residence, 39 Westcourt Rd New Lambton
- Map 6: Proposed Heritage Map Residence, 39 Westcourt Rd New Lambton
- Map 7: Site Air Photo Map Brick Stormwater Culvert, 41 Wallarah Rd New Lambton
- Map 8: Existing Heritage Map Brick Stormwater Culvert, 41 Wallarah Rd New Lambton
- Map 9: Proposed Heritage Map Brick Stormwater Culvert, 41 Wallarah Rd New Lambton
- Map 10: Site Air Photo Map Wynn Court, 25 Parnell Pl Newcastle East
- Map 11: Existing Heritage Map Wynn Court, 25 Parnell Pl Newcastle East
- Map 12: Proposed Heritage Map Wynn Court, 25 Parnell Pl Newcastle East
- Map 13: Site Air Photo Map Gladstone Hotel, 36 Mitchell St Stockton
- Map 14: Existing Heritage Map Gladstone Hotel, 36 Mitchell St Stockton
- Map 15: Proposed Heritage Map Gladstone Hotel, 36 Mitchell St Stockton
- Map 16: Site Air Photo Map Stockton Cemetery, 344 Fullerton St Stockton
- Map 17: Existing Heritage Map Stockton Cemetery, 344 Fullerton St Stockton
- Map 18: Proposed Heritage Map Stockton Cemetery, 344 Fullerton St Stockton



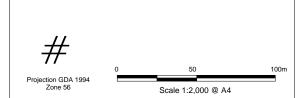
Site Air Photo Map

Cadastre


Cadastre base data 01/08/2007 © LPMA
Addendum data 06/01/2016 © Newcastle City Council

Subject Site

Suburb boundary



Planning Proposal - Residence - 33 Westcourt Road, New Lambton - Site Air Photo Map





Existing Heritage Map

Heritage

Conservation Area - General

Item - General

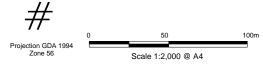
Item - Archaeological

Item - Landscape

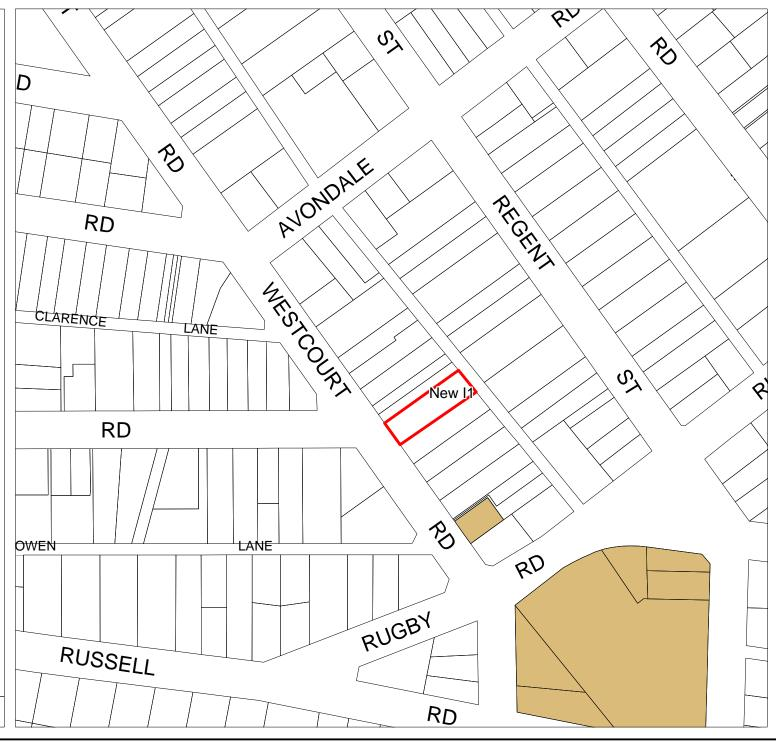
Cadastre

Cadastre base data 01/08/2007 © LPMA
Addendum data 06/01/2016 © Newcastle City Council

Subject Site



Planning Proposal - Residence - 33 Westcourt Road, New Lambton - Existing Heritage Map





Proposed Heritage Map

Heritage

Conservation Area - General

Item - General

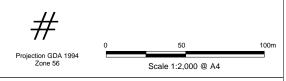
Item - Archaeological

Item - Landscape

Cadastre

Cadastre base data 01/08/2007 © LPMA
Addendum data 06/01/2016 © Newcastle City Council

Subject Site



Planning Proposal - Residence - 33 Westcourt Road, New Lambton - Proposed Heritage Map





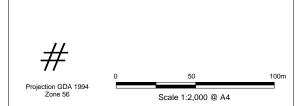
Site Air Photo Map

Cadastre

Cadastre base data 01/08/2007 © LPMA
Addendum data 06/01/2016 © Newcastle City Council

Subject Site

Suburb boundary



Planning Proposal - Residence - 39 Westcourt Road, New Lambton - Site Air Photo Map





Existing Heritage Map

Heritage

Conservation Area - General

Item - General

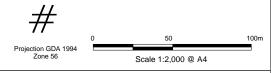
Item - Archaeological

Item - Landscape

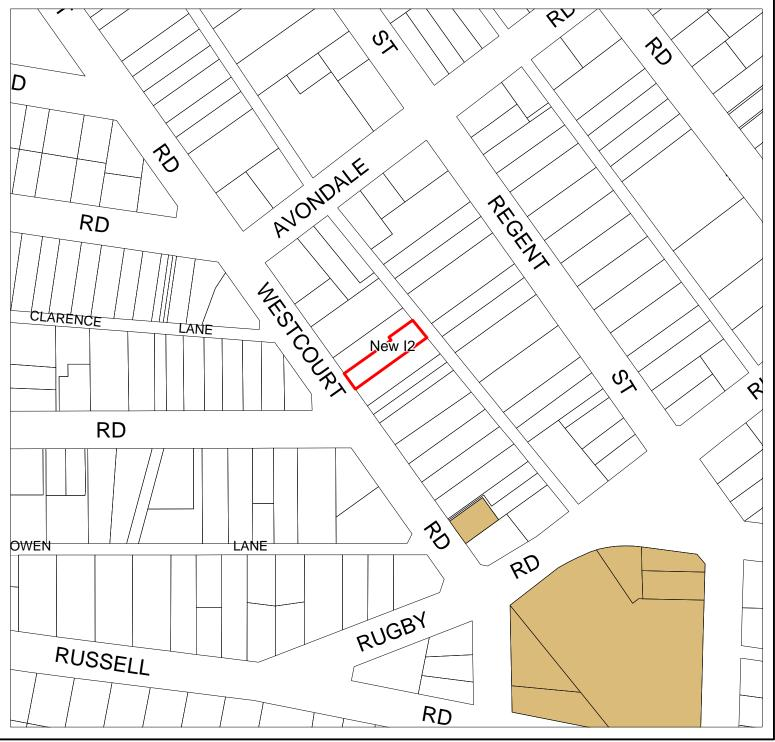
Cadastre

Cadastre base data 01/08/2007 © LPMA Addendum data 06/01/2016 © Newcastle City Council

Subject Site



Planning Proposal - Residence - 39 Westcourt Road, New Lambton - Existing Heritage Map





Proposed Heritage Map

Heritage

Conservation Area - General

Item - General

Item - Archaeological

Item - Landscape

Cadastre

Cadastre base data 01/08/2007 © LPMA Addendum data 06/01/2016 © Newcastle City Council

Subject Site



Planning Proposal - Residence - 39 Westcourt Road, New Lambton - Proposed Heritage Map





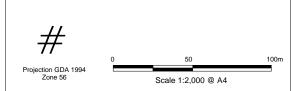
Site Air Photo Map

Cadastre


Cadastre base data 01/08/2007 © LPMA Addendum data 06/01/2016 © Newcastle City Council

Subject Site

Suburb boundary



Planning Proposal - Brick Stormwater Culvert - Site Air Photo Map





Existing Heritage Map

Heritage

Conservation Area - General

Item - General

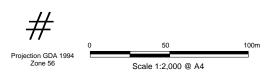
Item - Archaeological

Item - Landscape

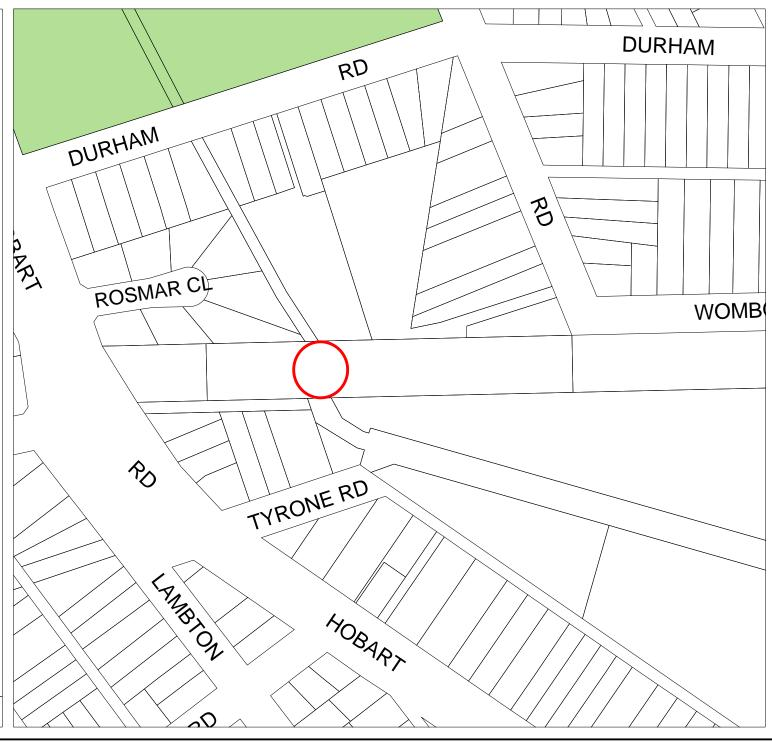
Cadastre


Cadastre base data 01/08/2007 © LPMA
Addendum data 06/01/2016 © Newcastle City Council

Subject Site



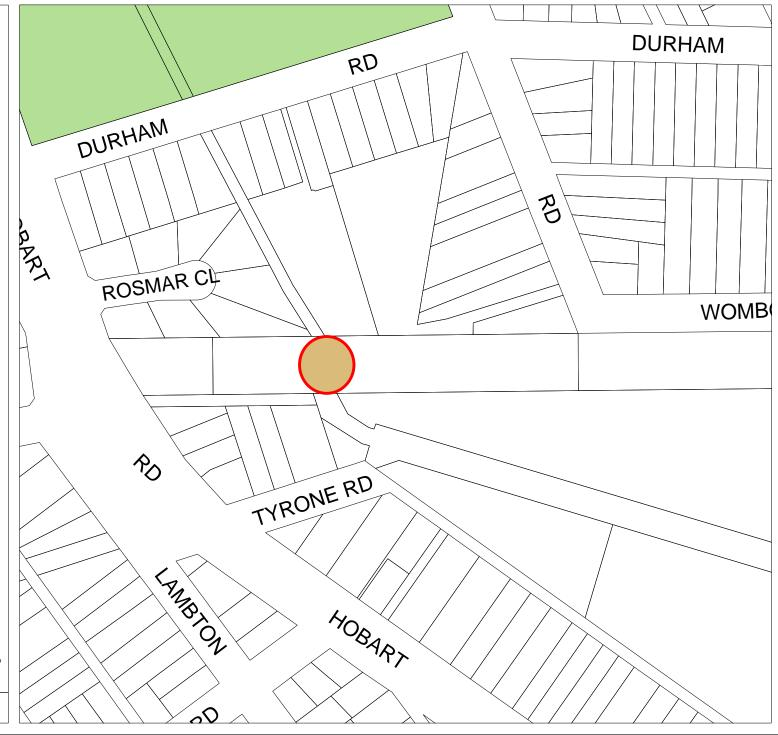
Planning Proposal - Brick Stormwater Culvert - Existing Heritage Map





Planning Proposal - Brick Stormwater Culvert -

Proposed Heritage Map





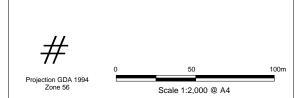
Site Air Photo Map

Cadastre

Cadastre base data 01/08/2007 © LPMA Addendum data 06/01/2016 © Newcastle City Council

Subject Site

Suburb boundary



Planning Proposal - Wynn Court - 25 Parnell Place, Newcastle East - Site Air Photo Map





Existing Heritage Map

Heritage

Conservation Area - General

Item - General

Item - Archaeological

Item - Landscape

Cadastre

Cadastre base data 01/08/2007 © LPMA
Addendum data 06/01/2016 © Newcastle City Council

Subject Site



Planning Proposal - Wynn Court - 25 Parnell Place, Newcastle East - Existing Heritage Map





Proposed Heritage Map

Heritage

Conservation Area - General

Item - General

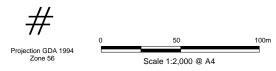
Item - Archaeological

Item - Landscape

Cadastre

Cadastre base data 01/08/2007 © LPMA Addendum data 06/01/2016 © Newcastle City Council

Subject Site



Planning Proposal - Wynn Court - 25 Parnell Place, Newcastle East - Proposed Heritage Map





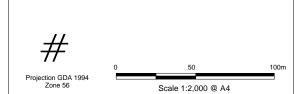
Site Air Photo Map

Cadastre

Cadastre base data 01/08/2007 © LPMA
Addendum data 06/01/2016 © Newcastle City Council

Subject Site

Suburb boundary



Planning Proposal - Gladstone Hotel - 36 Mitchell Street, Stockton - Site Air Photo Map





Existing Heritage Map

Heritage

Conservation Area - General

Item - General

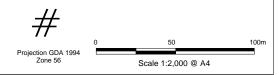
Item - Archaeological

Item - Landscape

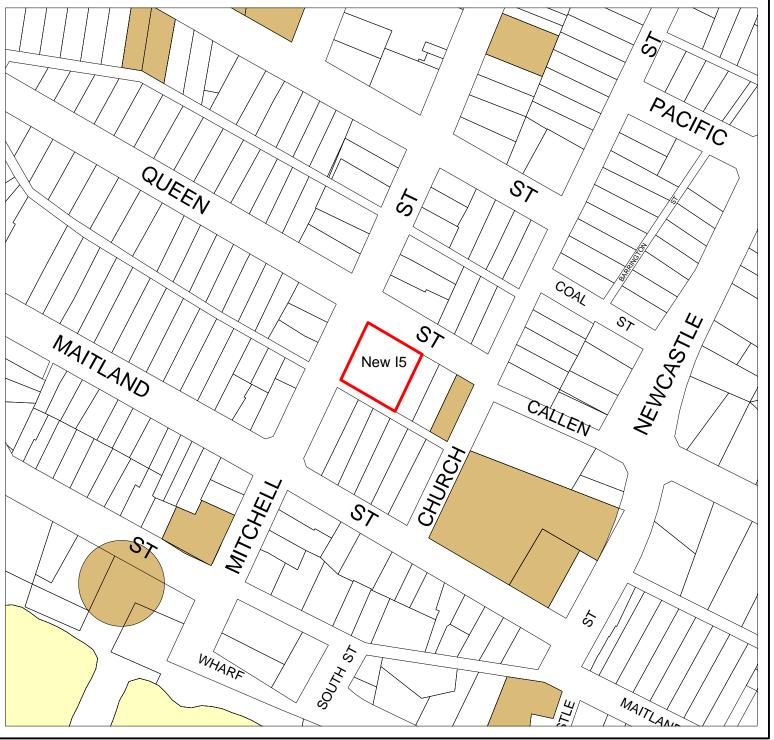
Cadastre

Cadastre base data 01/08/2007 © LPMA Addendum data 06/01/2016 © Newcastle City Council

Subject Site



Planning Proposal - Gladstone Hotel - 36 Mitchell Street, Stockton - Existing Heritage Map





Proposed Heritage Map

Heritage

Conservation Area - General

Item - General

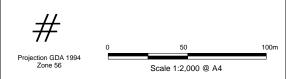
Item - Archaeological

Item - Landscape

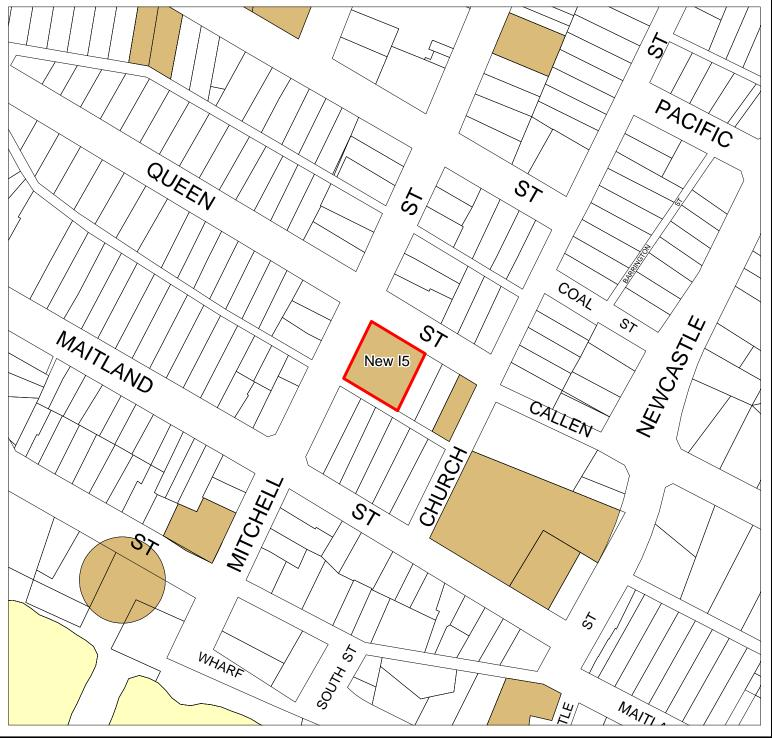
Cadastre

Cadastre base data 01/08/2007 © LPMA
Addendum data 06/01/2016 © Newcastle City Council

Subject Site



Planning Proposal - Gladstone Hotel - 36 Mitchell Street, Stockton - Proposed Heritage Map





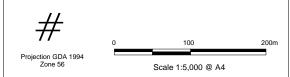
Site Air Photo Map

Cadastre

Cadastre base data 01/08/2007 © LPMA Addendum data 06/01/2016 © Newcastle City Council

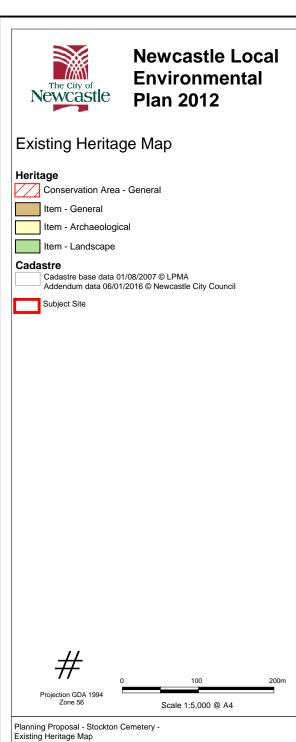
Subject Site

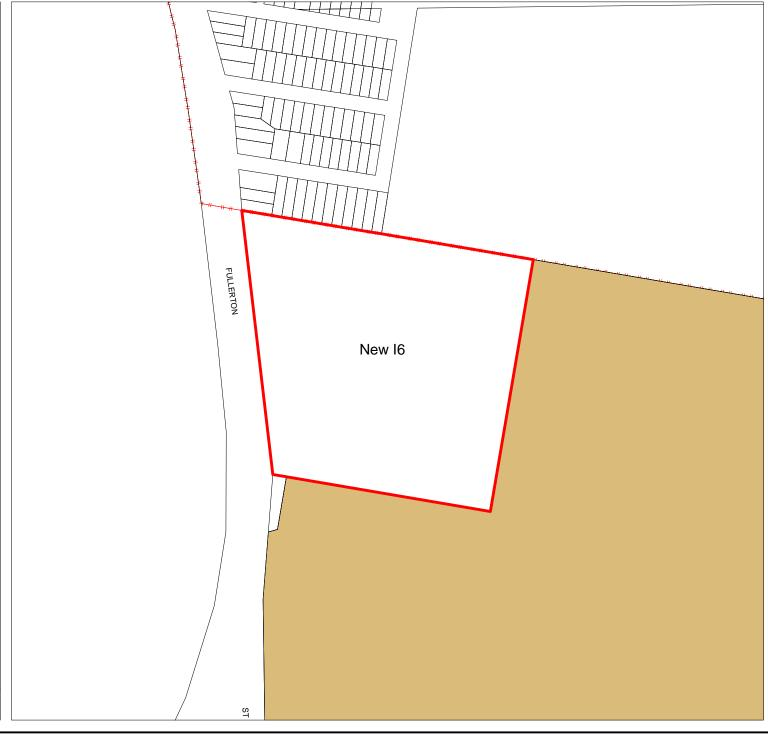
Suburb boundary




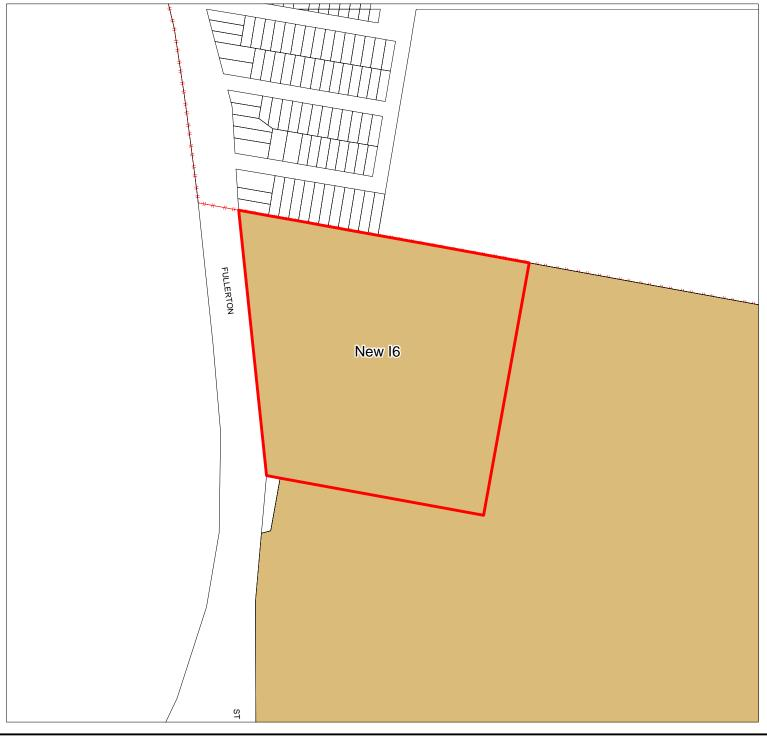
Planning Proposal - Stockton Cemetery - Site Air Photo Map











Planning Proposal to amend Newcastle LEP 2012



Heritage Amendments

Appendix E - Archaeological Sites

Archaeological Sites:

- Map 1: Site Air Photo Map Underground Well ,Bala St Adamstown
- Map 2: Existing Heritage Map Underground Well, Bala St Adamstown
- Map 3: Proposed Heritage Map Underground Well, Bala St Adamstown
- Map 4: Site Air Photo Map Old Wallsend Cemetery Park, 25 Newcastle Rd Wallsend
- Map 5: Existing Heritage Map Old Wallsend Cemetery Park, 25 Newcastle Rd Wallsend
- Map 6: Proposed Heritage Map Old Wallsend Cemetery Park, 25 Newcastle Rd Wallsend
- Map 7: Site Air Photo Map Tarro historic site, 16 Anderson Dr Tarro
- Map 8: Existing Heritage Map Tarro historic site, 16 Anderson Dr Tarro
- Map 9: Proposed Heritage Map Tarro historic site, 16 Anderson Dr Tarro
- Map 10: Site Air Photo Map Former industrial site RA Ritchie & Sons and Hudson Bros Engineering, 20 Greenway St Wickham
- Map 11: Existing Heritage Map Former industrial site RA Ritchie & Sons and Hudson Bros Engineering, 20 Greenway St Wickham
- Map 12: Proposed Heritage Map Former industrial site RA Ritchie & Sons and Hudson Bros Engineering, 20 Greenway St Wickham



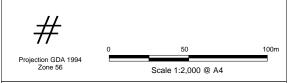
Site Air Photo Map

Cadastre


Cadastre base data 01/08/2007 © LPMA Addendum data 06/01/2016 © Newcastle City Council

Subject Site

Suburb boundary



Planning Proposal - Underground Well - Bala Street, Adamstown - Site Air Photo Map





Existing Heritage Map

Heritage

Conservation Area - General

Item - General

Item - Archaeological

Item - Landscape

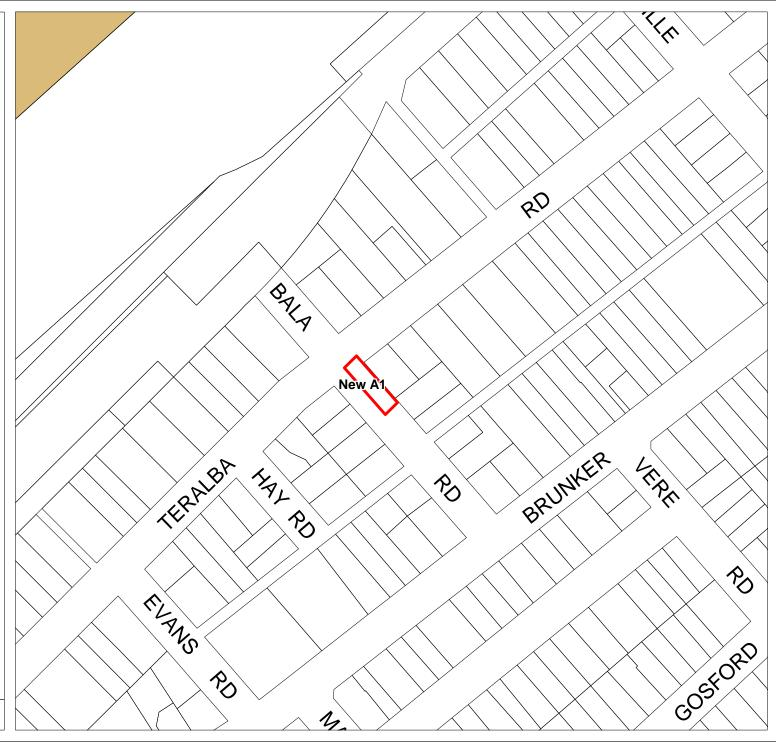
Cadastre

Cadastre base data 01/08/2007 © LPMA
Addendum data 06/01/2016 © Newcastle City Council

Subject Site



Planning Proposal - Underground Well - Bala Street, Adamstown - Existing Heritage Map





Proposed Heritage Map

Heritage

Conservation Area - General

Item - General

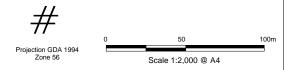
Item - Archaeological

Item - Landscape

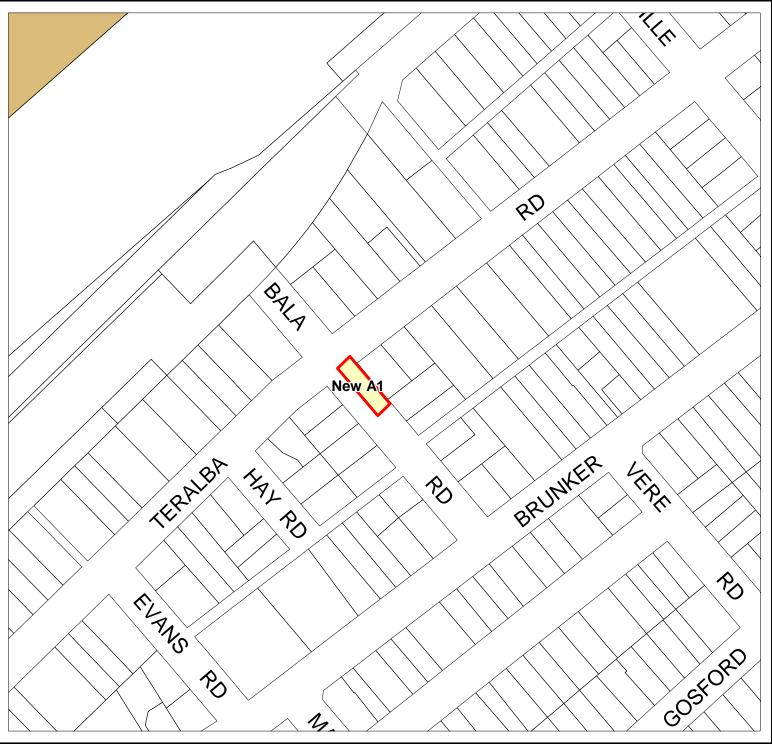
Cadastre

Cadastre base data 01/08/2007 © LPMA
Addendum data 06/01/2016 © Newcastle City Council

Subject Site



Planning Proposal - Underground Well - Bala Street, Adamstown - Proposed Heritage Map





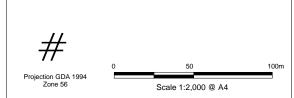
Site Air Photo Map

Cadastre

Cadastre base data 01/08/2007 © LPMA Addendum data 06/01/2016 © Newcastle City Council

Subject Site

Suburb boundary



Planning Proposal - Old Wallsend Cemetery Park - Site Air Photo Map





Existing Heritage Map

Heritage

Conservation Area - General

Item - General

Item - Archaeological

Item - Landscape

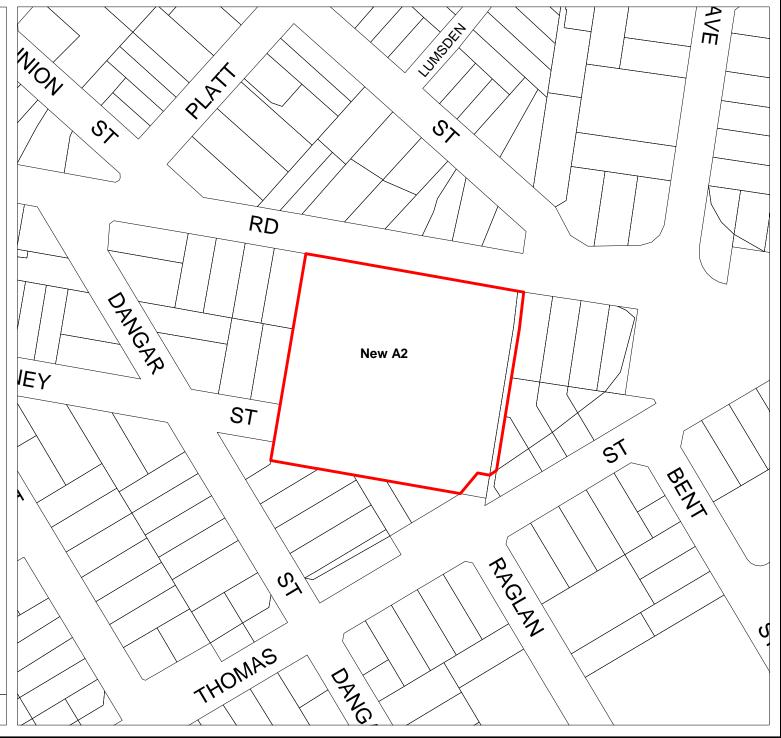
Cadastre

Cadastre base data 01/08/2007 © LPMA
Addendum data 06/01/2016 © Newcastle City Council

Subject Site



Planning Proposal - Old Wallsend Cemetery Park - Existing Heritage Map





Proposed Heritage Map

Heritage

Conservation Area - General

Item - General

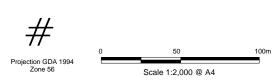
Item - Archaeological

Item - Landscape

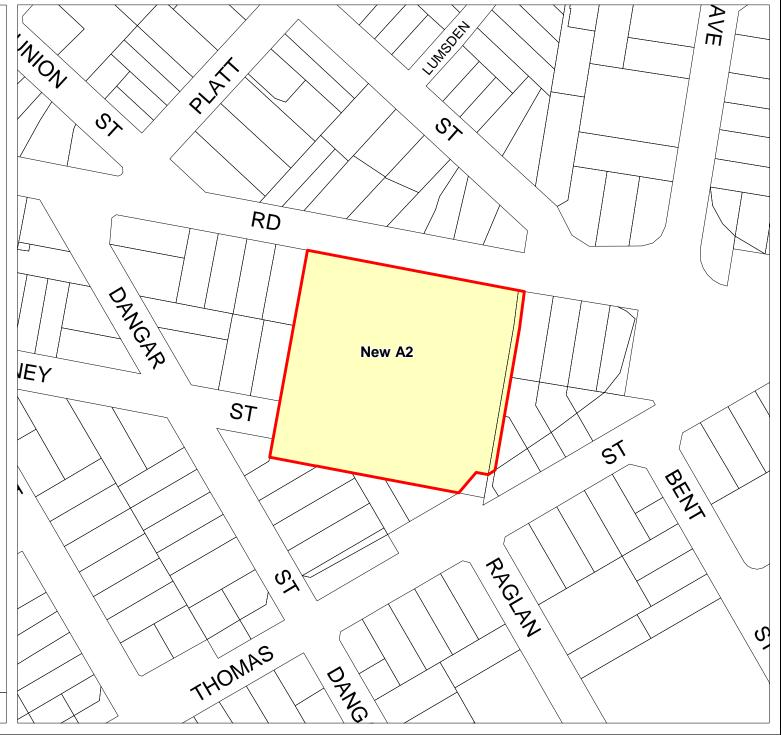
Cadastre

Cadastre base data 01/08/2007 © LPMA
Addendum data 06/01/2016 © Newcastle City Council

Subject Site



Planning Proposal - Old Wallsend Cemetery Park - Proposed Heritage Map





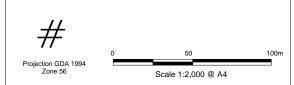
Site Air Photo Map

Cadastre

Cadastre base data 01/08/2007 © LPMA Addendum data 06/01/2016 © Newcastle City Council

Subject Site

Suburb boundary



Planning Proposal - Tarro Historic Site - Original Township - Site Air Photo Map





Existing Heritage Map

Heritage

Conservation Area - General

Item - General

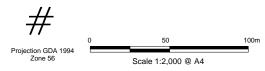
Item - Archaeological

Item - Landscape

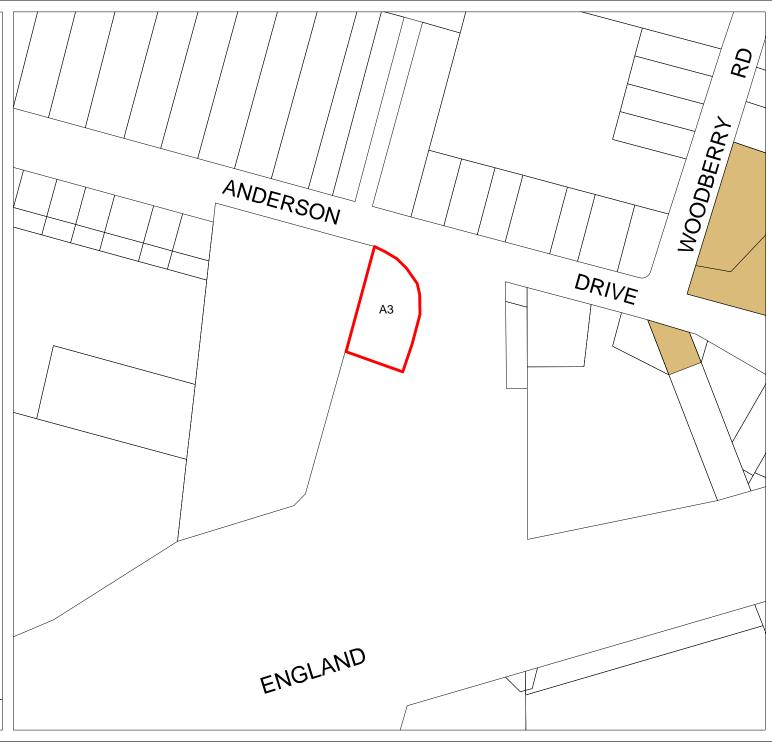
Cadastre

Cadastre base data 01/08/2007 © LPMA
Addendum data 06/01/2016 © Newcastle City Council

Subject Site



Planning Proposal - Tarro Historic Site - Original Township - Existing Heritage Map





Proposed Heritage Map

Heritage

Conservation Area - General

Item - General

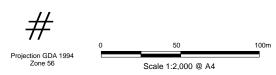
Item - Archaeological

Item - Landscape

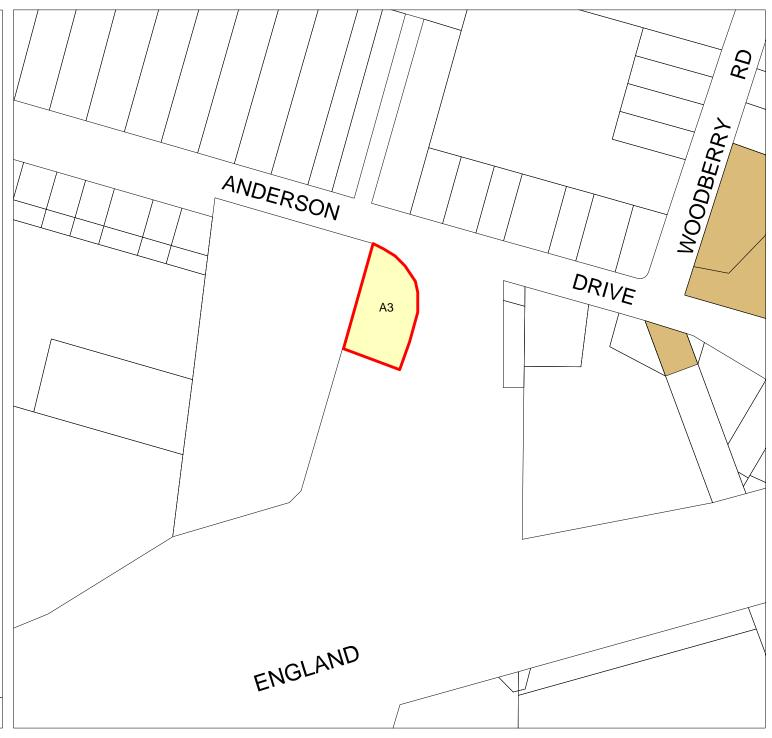
Cadastre

Cadastre base data 01/08/2007 © LPMA
Addendum data 06/01/2016 © Newcastle City Council

Subject Site



Planning Proposal - Tarro Historic Site - Original Township - Proposed Heritage Map





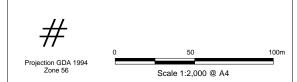
Site Air Photo Map

Cadastre

Cadastre base data 01/08/2007 © LPMA Addendum data 06/01/2016 © Newcastle City Council

Subject Site

Suburb boundary



Planning Proposal - RA Richie & Sons and Hudson Bros Engineering (Former Industrial Site) - Site Air Photo Map





Heritage

Conservation Area - General

Item - General

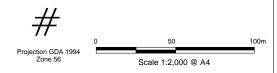
Item - Archaeological

Item - Landscape

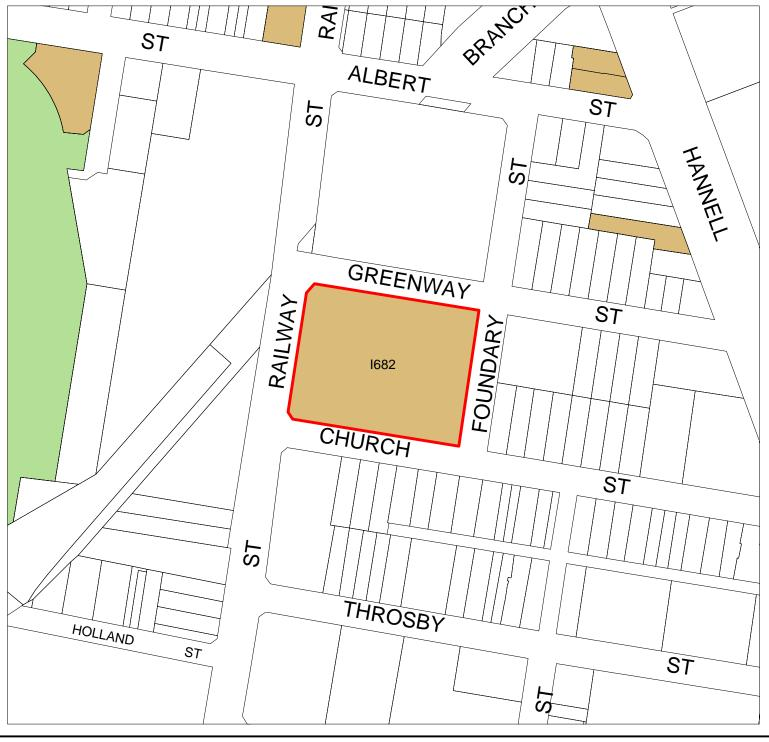
Cadastre


Cadastre base data 01/08/2007 © LPMA Addendum data 06/01/2016 © Newcastle City Council

Subject Site



Planning Proposal - RA Richie & Sons and Hudson Bros Engineering (Former Industrial Site) - Existing Heritage Map





(Former Industrial Site) - Proposed Heritage Map

